# Avis Publics - Tronçon 2

**Edson Leader** 

Hinton Parklander

Jasper Fitzhugh

**4** MONDAY, AUGUST 5, 2019 THE EDSON LEADER

#### **PUBLIC NOTICE**





National Energy Board

#### Trans Mountain Pipeline ULC, as General Partner of Trans Mountain Pipeline L.P. **Trans Mountain Expansion Project Notice of Proposed Detailed Route** Pursuant to Paragraph 34(1)(b) of the National Energy Board Act

IN THE MATTER OF the National Energy Board Act and the Regulations made thereunder.

AND IN THE MATTER OF Certificate of Public Convenience and Necessity OC-065 approving the general route of the Trans Mountain Expansion Project.

AND IN THE MATTER OF an application by Trans Mountain Pipeline ULC, on behalf of Trans Mountain Pipeline L.P., ("Trans Mountain"), respecting the determination and approval of the detailed route for the construction of the Trans Mountain Expansion Project, approximately 1179.9 kilometres in length, commencing at Trans Mountain's Terminal located in Sherwood Park, Alberta to Westridge Marine Terminal located in Burnaby, British Columbia as shown on the adjacent Route Map.

If you anticipate that your lands may be adversely affected by the proposed detailed route of the Trans Mountain Expansion Project, you may oppose the proposed detailed route by filing a written statement of opposition with the National Energy Board (Board) within thirty (30) days of the publication of this notice. The written statement of opposition must set out the nature of your interest in the proposed detailed route and the grounds for your opposition to that route. In light of the previous detailed route processes that were conducted for the Trans Mountain Expansion Project in 2017 and 2018 the Board will only accept statements of opposition that raise concerns regarding a material change in circumstances from the original detailed route processes. A copy of any written statement of opposition to this detailed route must be sent to the following addresses:

**National Energy Board** Suite 210, 517 Tenth Avenue SW Calgary, Alberta T2R 0A8

Attention: Sheri Young, Secretary of the Board Phone: 403-292-4800

Toll Free Fax: 1-877-288-8803

Email: TMX.ProcessHelp@neb-one.gc.ca Website: www.neb-one.gc.ca

And to:

**Trans Mountain Expansion Project** Suite 2700. 300 5th Ave SW. Calgary Alberta T2P 5J2. Fax: 403-514-6401

Attention: Alain Parisé, Director, Land Email: TMEP\_Land@transmountain.com The process for considering statements of opposition will be as follows:

- · Previous detailed route decisions, including conditions imposed by the Board, will stand if no statement of opposition is filed in relation to them within thirty (30) days following the publication of this notice. Accordingly, no action on the part of a landowner is required to ensure that Trans Mountain continues to be bound by the conditions in the original detailed route decisions.
- If a written statement of opposition is filed with the Board within thirty (30) days following the publication of this notice, the statement relates to a previous detailed route decision, and the statement raises concerns regarding a material change in circumstances from the original detailed route process, the Board will conduct a review of the previous detailed route decision.
- · For detailed route hearings that were in progress on August 30, 2018 and no decision was issued, landowners and Indigenous communities need to register their continued objection by filing a statement of opposition within thirty (30) days following the publication of this notice. The Board will then continue the hearing and may add new process steps, as necessary, to address any valid concerns with respect to changed circumstances.
- · Landowners and Indigenous communities that did not file a statement of opposition in the previous detailed route process, whose statement of opposition was rejected or that withdrew their statement of opposition prior to a detailed route hearing, may file a new statement of opposition within thirty (30) days following the publication of this notice. If the statement of opposition raises a material change in circumstances, the Board will hold a hearing to consider those concerns, in relation to any section or part of the pipeline affected by the concerns disclosed in the written statement.

The Board is not required to give any notice, hold any hearing or take any other action with respect to any written statement of opposition filed with the Board and may at any time disregard any such written statement if the person who filed the statement files a notice of withdrawal, or if it appears to the Board that the statement is frivolous, vexatious or is not made in good faith. If the Board determines it appropriate to hold a public hearing, the Board will fix a suitable time

and place for the hearing and will publish a notice of the hearing in at least one issue of a publication in general circulation within the area in which the lands acquired or proposed to be acquired are situated. The Board will also send a notice of the public hearing to each person who has filed a written statement of opposition with the Board. The public hearing will be conducted within the area in which the lands to which the statement relates are situated. The Board, or a person authorized by the Board, may make such inspection of the lands acquired or proposed to be acquired, or affected by, construction of the Trans Mountain Expansion Project, as deemed necessary by the Board.

If the Board determines a public hearing is required, the Board will permit each person who filed a written statement of opposition that met the requirements to make representations and may allow any other interested person to make representations before it as the Board deems proper. The Board will take into account all written statements of opposition and all representations made at the public hearing in determining the best possible route of the pipeline, and the most appropriate methods and timing of construction for the Trans Mountain Expansion. The Board may impose in any approval, such terms and conditions as it considers proper. Where the Board has held a public hearing in respect of any section or part of the Trans Mountain Expansion Project, and has approved or refused to approve the plan, profile and book of reference respecting that section or part, it will forward a copy of its decision and reasons to the Minister and each person who made representations to the Board at the public hearing.

The Board may fix such amount as it deems reasonable in respect of the actual costs reasonably incurred by any person who makes representations to the Board at such a public hearing, and the amount so fixed will be paid forthwith to the person by Trans Mountain.

Copies of the plan, profile and book of reference for the detailed route of the Trans Mountain Expansion Project may be obtained by calling 1-866-514-6700 or emailing info@transmountain.com. You may also view it online at https://www.transmountain.com/ detailed-route or in person at:

**National Energy Board Library** 2nd Floor, 517 Tenth Avenue SW Calgary, Alberta T2R 0A8 Toll Free Telephone: 1-800-899-1265 Information and templates, including a Statement of Opposition form, are also available at www.neb-one.gc.ca/TransMountainExpansion.

A copy of any such written statement of opposition to this detailed route must be sent to the following addresses:

**National Energy Board** Suite 210, 517 Tenth Avenue SW Calgary, Alberta T2R 0A8 Attention: Sheri Young, Secretary of the Board Toll Free Fax: 1-877-288-8803 Email: TMX.ProcessHelp@neb-one.gc.ca Website: www.neb-one.gc.ca

**Trans Mountain Expansion Project** Suite 2700, 300 5th Ave SW Calgary Alberta T2P 5J2 Attention: Alain Parisé, Director, Land Fax: 403-514-6401 Email: TMEP\_Land@transmountain.com

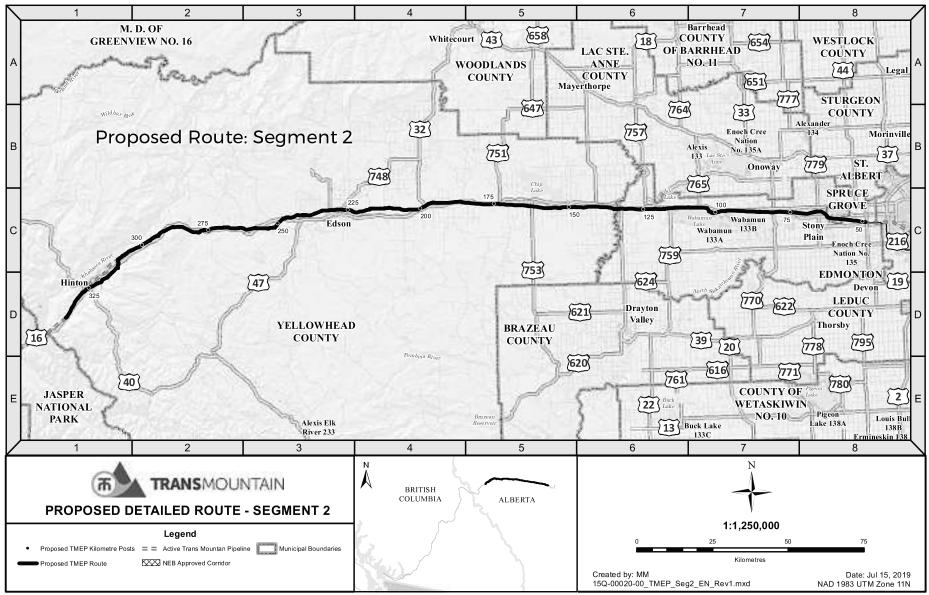
The Board's Alternative Dispute Resolution (ADR) process will be available and communicated by the Board when it is determined a public hearing will be held for your statement of opposition. An ADR process could take the form of a meeting between you and Trans Mountain, which may be facilitated by trained Board staff or by another neutral third party. The facilitator would assist you and Trans Mountain to develop a process that may help to resolve outstanding issues.

For more information or for any questions, you can contact a National Energy Board Process Advisor at 1-800-899-1265 or TMX.ProcessHelp@ neb-one.gc.ca.

Should you have any questions concerning this notice, the proposed detailed route, or the Board's detailed route procedures, please contact Trans Mountain at 1-866-454-4717 or info@transmountain.com and a Trans Mountain representative will return your call.

MONDAY, AUGUST 5, 2019 5 THE EDSON LEADER

# **PUBLIC NOTICE**



The information contained herein is compiled from various government and industry sources, subject to copyright and includes but is not limited to: Copyright:© 2014 Earl; ©2019 Department of Natural Resources Canada; ©2019 Government of Alberta; ©2019 Province of British Columbia

#### **Property Identification**

SF 28-52-26-W4M

Plan 1722661, Block 5, Lot 5 of NE 28-52-26-W4M Plan 1722661, Block 5, Lot 4 of NE 28-52-26-W4M NW 28-52-26-W4M

NE 29-52-26-W4M

Plan 5597MC, Block A of NW 29-52-26-W4M

Plan 491TR, Lot C of NW 29-52-26-W4M

Plan 4185RS, Block 1, Lot 1 of NE 30-52-26-W4M Plan 4185RS, Block 1, Lot 2 of NE 30-52-26-W4M

Plan 4185RS, Block 1, Lot 3 of NE 30-52-26-W4M

Plan 4185RS, Block 1, Lot R of NE 30-52-26-W4M

Plan 1775RS, Block C of NE 30-52-26-W4M

Ptn. of NW 30-52-26-W4M

SW 31-52-26-W4M

Plan 0828768, Block 1, Lot 1 of SE 36-52-27-W4M

NE 25-52-27-W4M

SE 36-52-27-W4M

SW 36-52-27-W4M

SE 35-52-27-W4M

SW 35-52-27-W4M

Plan 1223022, Block 5, Lot 2 of SE 34-52-27-W4M Plan 1223022. Block 5. Lot 3 of SE 34-52-27-W4M

Plan 1525617, Block 3, Lot 12 of SW 34-52-27-W4M

Plan 1525617, Block 3, Lot 11 of SW 34-52-27-W4M

Plan 1525617. Block 4. Lot 7 of SW 34-52-27-W4M Plan 1523298, Block 1, Lot 10 of SW 34-52-27-W4M

Plan 1523298, Block 1, Lot 9 of SW 34-52-27-W4M Plan 1523298, Block 1, Lot 8 of SW 34-52-27-W4M Plan 0020866, Lot 1 of SE 33-52-27-W4M

SE 33-52-27-W4M

Plan 9925234, Block 4, Lot 11B of NE 33-52-27-W4M Plan 9925234, Block 4, Lot 11A of NE 33-52-27-W4M Plan 9925234, Block 4, Lot 12PUL

of NE 33-52-27-W4M

Plan 7722050. Block 4. Lot 12 of NW 33-52-27-W4M Plan 7722050, Block 4, Lot 13 of NW 33-52-27-W4M Plan 1421557, Block 5, Lot 7A of NW 33-52-27-W4M

Plan 7722050, Block 5, Lot 7 of NW 33-52-27-W4M Plan 7722050, Block 5, Lot 5-R of NW 33-52-27-W4M Plan 7722050, Block 5, Lot 4 of NW 33-52-27-W4M

Plan 0123382, Block 5, Lot 2B of NW 33-52-27-W4M Plan 0123382. Block 5. Lot 2A of NW 33-52-27-W4M

Plan 7722050. Block 5. Lot 1 of NW 33-52-27-W4M NF 32-52-27-W4M

Ptn. of NW 32-52-27-W4M Plan 6267R, Railway Right Of Way

of NW 32-52-27-W4M NW 32-52-27-W4M SW 5-53-27-W4M

SE 6-53-27-W4M

NE 6-53-27-W4M

NW 6-53-27-W4M S 1/2 of SW 7-53-27-W4M

Ptn. of SE 12-53-28-W4M

of SE 12-53-1-W5M

SE 12-53-28-W4M

Plan 9520308, Lot 1 of SW 12-53-28-W4M Filed Plan 1290TR, Pump Station Site

SW 12-53-1-W5N

NW 1-53-1-W5M

Plan 0822018, Block 1, Lot 2 of NW 1-53-1-W5M

NE 2-53-1-W5M NW 2-53-1-W5M

NE 3-53-1-W5M

NW 3-53-1-W5M

NF 4-53-1-W5M

NW 4-53-1-W5M

Ptn. of NE 5-53-1-W5M

Ptn. of SE 8-53-1-W5M

Plan 8220443, Block 1, Lot 16 of SW 8-53-1-W5M Plan 8220443, Block 1, Lot 17 of SW 8-53-1-W5M Plan 8220443, Block 1, Lot 19 of SW 8-53-1-W5M

Plan 8220443, Block 6, Lot 7 of SW 8-53-1-W5M

Plan 8220443, Block 6, Lot 4 of SW 8-53-1-W5M

Plan 8220443, Block 6, Lot 3 of SW 8-53-1-W5M Plan 8220443, Block 6, Lot 2 of SW 8-53-1-W5M

Plan 8220443, Block 6, Lot 1MR of SW 8-53-1-W5M SE 7-53-1-W5N

Plan 3984TR, Block A of SE 7-53-1-W5M

Plan 169TR, Block 3 of SW 7-53-1-W5M Plan 169 T.R., Block 2 of SW 7-53-1-W5M

Plan 8120870, Block 2, Lot 39MR of SE 12-53-2-W5M

Plan 8120870. Block 2. Lot A of SE 12-53-2-W5M Plan 8120870, Block 2, Lot 30 of SE 12-53-2-W5M Plan 8120870, Block 2, Lot 29 of SE 12-53-2-W5M

Plan 8120870. Block 2. Lot 28 of SE 12-53-2-W5M Plan 8120870, Block 2, Lot 27 of SE 12-53-2-W5M Plan 8120870, Block 2, Lot 26 of SE 12-53-2-W5M

Plan 8120870, Block 1, Lot 12 of SE 12-53-2-W5M

Plan 7620086, Block 1, Lot 12 of W 12-53-2-W5M Plan 7620086, Block 4, Lot 10 of W 12-53-2-W5M

Plan 7620086, Block 4, Lot R-4 (Reserve) of W 12-53-2-W5M

of W 12-53-2-W5M

Plan 7922398, Block 4, Lot 6A of SW 12-53-2-W5M Plan 7620086, Block 3, Lot 4 of W 12-53-2-W5M Plan 7620086, Block 3, Lot R-6 (Reserve)

SE 11-53-2-W5M

Descriptive Plan 0024717, Lot 1 of SE 11-53-2-W5M Plan 0524274, Block 1, Lot 17 of SW 11-53-2-W5M Plan 8021703, Block 3, Lot 6 of SW 11-53-2-W5M

Plan 8021703, Block 3, Lot 5 of SW 11-53-2-W5M

Plan 8021703. Block 3. Lot 4 of SW 11-53-2-W5M Plan 8021703, Block 3, Lot 2A of SW 11-53-2-W5M

Plan 8021703, Block 3, Lot 1MR Municipal Reserve of SW 11-53-2-W5M

SE 10-53-2-W5M

SW 10-53-2-W5M

S 1/2 of SE 9-53-2-W5M

N 1/2 of SE 9-53-2-W5M

SW 9-53-2-W5M

Ptn. of SE 8-53-2-W5M

Ptn. of SW 8-53-2-W5M

Ptn. of SE 7-53-2-W5M

Ptn. of SW 7-53-2-W5M Plan 9222931, Lot 1 of SE 12-53-3-W5M

Plan 9222931. Lot 2 of SE 12-53-3-W5M

Ptn. of NE 12-53-3-W5M

Ptn. Lsd 3, 4 & 6, N 1/2 & SE of Lsd 5

of SW 12-53-3-W5M NW 12-53-3-W5M

NE 11-53-3-W5M

**6** MONDAY, AUGUST 5, 2019 THE EDSON LEADER

#### **PUBLIC NOTICE**

Plan 0323500. Block 1. Lot 3 of SE 24-53-18-W5M NW 11-53-3-W5M Ptn. of NW 14-53-7-W5M NE 29-53-11-W5M SE 28-53-15-W5M Plan 8021363, Block 1 of NE 10-53-3-W5M NE 15-53-7-W5M NW 29-53-11-W5M S 1/2 of SW 28-53-15-W5M SE 24-53-18-W5M Plan 7921360, Block 3, Lot 26 of S 29-53-15-W5M N 1/2 of NW 15-53-7-W5M N 1/2 of NE 13-53-18-W5M NW 10-53-3-W5M NE 30-53-11-W5M NW 30-53-11-W5M Plan 7921360, Block 3, Lot 24 of S 29-53-15-W5M NW 13-53-18-W5M NW 10-53-3-W5M NE 16-53-7-W5M NW 10-53-3-W5M NW 16-53-7-W5M Ptn. of NE 25-53-12-W5M Plan 7921360, Block 3, Lot 23 of S 29-53-15-W5M NE 14-53-18-W5M Descriptive Plan 0024016. Lot 1 of SW 21-53-7-W5M NW 10-53-3-W5M Ptn. of NW 25-53-12-W5M Plan 7921360. Block 2. Lot 1 of S 29-53-15-W5M NW 14-53-18-W5M Plan 2146AT, Block X of SE 20-53-7-W5M NE 26-53-12-W5M Plan 7921360, Block 2, Lot 6 of S 29-53-15-W5M Ptn. of NE 9-53-3-W5M NE 15-53-18-W5M Plan 1070Al, Ptn. Block (Z) of SE 20-53-7-W5M Ptn. of NW 26-53-12-W5M Plan 7921360, Block 2, Lot 7 of S 29-53-15-W5M NW 15-53-18-W5M NW 9-53-3-W5M NF 16-53-18-W5M Ptn. of NW 9-53-3-W5M NE 17-53-7-W5M Ptn. of NE 27-53-12-W5M Plan 7921360, Block 2, Lot 8 of S 29-53-15-W5M NE 8-53-3-W5M Plan 7921360. Block 2. Lot 9 of SW 29-53-15-W5M NW 16-53-18-W5M NW 17-53-7-W5M Ptn. of NW 27-53-12-W5M Plan 7720875, Lot 1-R (Reserve) of NW 17-53-7-W5M Ptn. of NE 28-53-12-W5M NE 17-53-18-W5M NW 8-53-3-W5M Plan 7921360, Block 2, Lot 10 of S 29-53-15-W5M NF 7-53-3-W5M Pembina River of NW 17-53-7-W5M NW 28-53-12-W5M Plan 7921360, Block 2, Lot 11 of S 29-53-15-W5M SE 17-53-18-W5M Ptn. of NW 7-53-3-W5M NE 18-53-7-W5M NE 29-53-12-W5M Plan 7921360, Block 2, Lot 14PUL of S 29-53-15-W5M SW 17-53-18-W5M Ptn. of SE 19-53-7-W5M NW 29-53-12-W5M SE 18-53-18-W5M Ptn. of NE 12-53-4-W5M SE 30-53-15-W5M Filed Plan 3781HW. Pump Site of SW 18-53-18-W5M Ptn. of NE 12-53-4-W5M SW 19-53-7-W5M NE 30-53-12-W5M SW 30-53-15-W5M Ptn. E 1/2 of NW 12-53-4-W5M Ptn. of SW 19-53-7-W5M SE 31-53-12-W5M Descriptive Plan 0623869, Block 1, Lot 1 Plan 168NY of SW 18-53-18-W5M of SE 25-53-16-W5M Ptn W 1/2 of NW 12-53-4-W5M SF 24-53-8-W5M Plan 9624243, Block 2, Lot 1 of SW 18-53-18-W5M Ptn. of SW 31-53-12-W5M Descriptive Plan 1422232, Block 2, Lot 6 Plan 9823804, Lot B of NW 12-53-4-W5M SW 24-53-8-W5M Plan 1123526, Block 1, Lot 4 of SE 36-53-13-W5M Ptn. of SE 13-53-19-W5M of SE 25-53-16-W5M Ptn. of SE 36-53-13-W5M Plan 7620526, Lot (R) (Reserve) of SE 13-53-19-W5M NE 11-53-4-W5M SE 23-53-8-W5M SW 25-53-16-W5M NW 11-53-4-W5M SW 23-53-8-W5M Ptn. of SE 36-53-13-W5M Plan 7620526. Lot A of SE 13-53-19-W5M Ptn. of NW 24-53-16-W5M Ptn. of SE 13-53-19-W5M NE 10-53-4-W5M SE 22-53-8-W5M Plan 5842KS, Lot A of SE 36-53-13-W5M NE 23-53-16-W5M Ptn. of NE 22-53-8-W5M Plan 3729NY, Lot (B) of SE 36-53-13-W5M Plan 8320018, Lot B of SE 13-53-19-W5M NW 10-53-4-W5M Plan 0120352, Block 2, Lot 3 of NW 23-53-16-W5M NE 9-53-4-W5M NW 22-53-8-W5M Ptn. of SE 36-53-13-W5M SW 13-53-19-W5M NW 23-53-16-W5M NE 21-53-8-W5M SW 36-53-13-W5M NW 12-53-19-W5M Plan 9624104, Block 1, Lot 2 of NE 22-53-16-W5M NE 11-53-19-W5M Desc. Plan 9122412, Lot 1 of E 8-53-4-W5M NW 21-53-8-W5M Plan 0728743, Block 2, Lot 1 of SE 35-53-13-W5M Wolf Creek of NE 22-53-16-W5M Ptn. of SE 17-53-4-W5M Plan 0622220, Block 1, Lot 1 of NW 21-53-8-W5M SE 35-53-13-W5M SE 11-53-19-W5M Ptn. of NE 22-53-16-W5M Ptn. of NE 17-53-4-W5M NE 20-53-8-W5M SW 35-53-13-W5M SW 11-53-19-W5M S 1/2 of NW 22-53-16-W5M NW 17-53-4-W5M NW 20-53-8-W5M SE 34-53-13-W5M NW 2-53-19-W5M SW 22-53-16-W5M Ptn. E 1/2 of 18-53-4-W5M NE 19-53-8-W5M Plan 2981KS, Block (C) of SW 34-53-13-W5M SW 2-53-19-W5M SF 21-53-16-W5M Ptn. E 1/2 of 18-53-4-W5M N 1/2 of SE 19-53-8-W5M Plan 2981KS, Block (A) of SW 34-53-13-W5M Plan 54RS of SE 3-53-19-W5M SW 21-53-16-W5M NW 18-53-4-W5M SW 19-53-8-W5M Plan 0520062. Block 1. Lot 1 of SE 33-53-13-W5M SE 3-53-19-W5M Ptn. Lsd 1 & 8 of 20-53-16-W5M NW 19-53-8-W5M Ptn. of NE 13-53-5-W5M SE 33-53-13-W5M SW 3-53-19-W5M McLeod River of SE 20-53-16-W5M SE 4-53-19-W5M NE 24-53-9-W5M SW 33-53-13-W5M NW 13-53-5-W5M Ptn. Lsd 2.7 & 8 of SE 20-53-16-W5M Plan 0023423, Block 1, Lot 3 of NE 14-53-5-W5M NW 24-53-9-W5M SF 32-53-13-W5M Plan 9521544. Lot 1 of SW 4-53-19-W5M Ptn. Lsd 9, 15 & 10 of NE 20-53-16-W5M Right of Way Plan 2238MC, Access and Meter E 1/2 of NW 14-53-5-W5M NE 23-53-9-W5M SE 5-53-19-W5M Lsd 13 & 14. Ptn. Lsd 11 & 12 of NW 20-53-16-W5M Station of SE 32-53-13-W5M NW 23-53-9-W5M S 1/2 of SW 5-53-19-W5M Plan 8820443, Area "A" & Area "B" N 1/2 of NE 19-53-16-W5M of NW 14-53-5-W5M Plan 7521708, Lot A of SW 32-53-13-W5M NE 22-53-9-W5M SE 6-53-19-W5M E 1/2 of NW 19-53-16-W5M Plan 7820448. Lot P of NW 14-53-5-W5M SW 32-53-13-W5M NW 22-53-9-W5M Ptn. of SW 6-53-19-W5M Plan 9021012, Block 1, Lot 1 of NW 19-53-16-W5M NE 15-53-5-W5M SE 31-53-13-W5M Railway Plan 54RS of SW 6-53-19-W5M NE 21-53-9-W5M W 1/2 of NW 19-53-16-W5M SW 31-53-13-W5M NW 15-53-5-W5M NW 21-53-9-W5M Ptn. of SW 6-53-19-W5M E 1/2 of NE 24-53-17-W5M Descriptive Plan 0024699, Lot 1 SE 36-53-14-W5M Ptn. of NE 20-53-9-W5M SE 1-53-20-W5M Plan 9521268, Block 2, Lot 2 of NE 24-53-17-W5M of NW 15-53-5-W5M SW 36-53-14-W5M SW 1-53-20-W5M NE 20-53-9-W5M Ptn. of NE 16-53-5-W5M Plan 9521268, Block 2, Lot 1 of NE 24-53-17-W5M Easterly Ptn. of NW 25-53-14-W5M NW 20-53-9-W5M SF 2-53-20-W5M Ptn. of NW 16-53-5-W5M Plan 3731MC of NW 24-53-17-W5M NW 25-53-14-W5M NE 19-53-9-W5M NE 35-52-20-W5M Plan 691AC of NW 24-53-17-W5M Lsd 15 & 16, Ptn. Lsd 9 & 10 of 17-53-5-W5M Ptn. of NE 26-53-14-W5M NW 19-53-9-W5M NW 35-52-20-W5M Ptn of NW 24-53-17-W5M Plan 0123370, Lot 2 of NW 17-53-5-W5M NE 26-53-14-W5M NE 24-53-10-W5M NE 34-52-20-W5M Ptn\_of NF 23-53-17-W5M Plan 0123370, Lot 1 of NW 17-53-5-W5M NW 26-53-14-W5M SE 3-53-20-W5M NW 24-53-10-W5M NE 18-53-5-W5M Plan 5453NY, Lot (D) of NW 23-53-17-W5M Ptn. of SW 26-53-14-W5M NE 23-53-10-W5M SW 3-53-20-W5M NW 18-53-5-W5M Plan 5453NY, Lot (C) of NW 23-53-17-W5M SE 27-53-14-W5M NW 23-53-10-W5M SE 4-53-20-W5M Plan 7721560, Lot 3 of NE 13-53-6-W5M Plan 5453NY, Lot (B) of NW 23-53-17-W5M NW 22-53-14-W5M NE 22-53-10-W5M SW 4-53-20-W5M Plan 7721560, Lot 1 of NE 13-53-6-W5M Plan 5453NY, Lot (A) of NW 23-53-17-W5M SW 27-53-14-W5M NW 22-53-10-W5M SE 5-53-20-W5M N 1/2 of NW 13-53-6-W5M Ptn. of NE 22-53-17-W5M NE 21-53-14-W5M SW 5-53-20-W5M Ptn. of NE 22-53-17-W5M Railway Plan 6091V of NW 13-53-6-W5M NW 21-53-14-W5M NW 21-53-10-W5M SE 6-53-20-W5M Ptn. N 1/2 of NW 13-53-6-W5M Plan 8371AA, Block (X) of NW 22-53-17-W5M NE 20-53-14-W5M NE 20-53-10-W5M SW 6-53-20-W5M NW 13-53-6-W5M Plan 9622722. Block A. Lot 1 of NE 21-53-17-W5M NW 20-53-14-W5M SE 29-53-10-W5M SE 1-53-21-W5M Plan 4418MC, Lot A of NE 14-53-6-W5M Plan 2071AC, Block (A) of NE 21-53-17-W5M NE 19-53-14-W5M SW 1-53-21-W5M SW 29-53-10-W5M NE 14-53-6-W5M Plan 7720071, Block Nineteen (19), Lot Ninety NW 19-53-14-W5M Plan 722110, Area A (Pump Station Site) SE 2-53-21-W5M Three-R (93-R) of E 21-53-17-W5M Ptn. of NW 14-53-6-W5M Plan 0722111, Area 'A' (Pump Stn Site) of SW 29-53-10-W5M SW 2-53-21-W5M N 1/2 of NW 21-53-17-W5M NE 15-53-6-W5M of NW 19-53-14-W5M SE 30-53-10-W5M SE 3-53-21-W5M Plan 489KS, Block X of NW 21-53-17-W5M Ptn. of NW 15-53-6-W5M Ptn. of NE 24-53-15-W5M SW 30-53-10-W5M SW 3-53-21-W5M Plan 9320119, Block 1, Lot 7 of NE 20-53-17-W5M Ptn. of NE 16-53-6-W5M Ptn. of NE 24-53-15-W5M SE 25-53-11-W5M SE 4-53-21-W5M Plan 1320169, Block 2, Lot 12 of NE 20-53-17-W5M Ptn. of NW 16-53-6-W5M Plan 0223980, Block 1, Lot 2 of NW 24-53-15-W5M SW 25-53-11-W5M NE 33-52-21-W5M Plan 3719ET, Block Two (2), Ptn. Lot Three (3) That Part of NW 16-53-6-W5M Plan 1122507, Block 1, Lot 3 of NW 24-53-15-W5M SE 26-53-11-W5M of NE 20-53-17-W5M NW 33-52-21-W5M Ptn. of NE 17-53-6-W5M Plan 1122507, Block 1, Lot 4 of NW 24-53-15-W5M SE 26-53-11-W5M NE 32-52-21-W5M NW 20-53-17-W5M NW 17-53-6-W5M W 1/2 of NW 24-53-15-W5M SW 26-53-11-W5M NE 19-53-17-W5M NW 32-52-21-W5M Desc. Plan 1022158. Block 1. Lot 2 Plan 1020547, Block 1, Lot 4 of SW 25-53-15-W5M SE 27-53-11-W5M SE 19-53-17-W5M NE 31-52-21-W5M of NE 18-53-6-W5M SE 26-53-15-W5M Plan 1025255, Block 1, Lot 4 of SW 27-53-11-W5M Railway Plan 3998X of NE 31-52-21-W5M Plan 0021462, Block 2, Lot 1 of SW 19-53-17-W5M Desc. Plan 1022158, Block 1, Lot 1 Ptn. of SE 26-53-15-W5M Plan 1025255, Block 1, Lot 3 of SW 27-53-11-W5M SE 31-52-21-W5M Plan 0021458, Lot 12ER of SW 19-53-17-W5M SW 26-53-15-W5M Plan 1025255, Block 1, Lot 1 of SW 27-53-11-W5M Bench Creek of SW 19-53-17-W5M SW 31-52-21-W5M NW 18-53-6-W5M Ptn. of SW 26-53-15-W5M SF 28-53-11-W5M NE 13-53-7-W5M Condominium Plan 0021458 of SW 19-53-17-W5M SE 36-52-22-W5M SE 27-53-15-W5M SW 28-53-11-W5M SW 36-52-22-W5M NW 13-53-7-W5M Condo Plan 0021458, Unit 8 of SW 19-53-17-W5M Descriptive Plan 9220726, Lot 1 of SE 27-53-15-W5M NW 28-53-11-W5M NW 36-52-22-W5M Descriptive Plan 9420627, Lot 1A of NE 14-53-7-W5M Condo Plan 0021458, Unit 9 of SW 19-53-17-W5M Plan 1220632, Block 1, Lot 1 of NE 29-53-11-W5M NE 14-53-7-W5M Condo Plan 0021458, Unit 10 of SW 19-53-17-W5M NE 35-52-22-W5M Plan 0827325, Block 4, Lot 1 of SE 28-53-15-W5M Plan 4065MC, Lot A of NE 29-53-11-W5M Ptn. of NW 14-53-7-W5M Plan 0021462, Block 1, Lot 1 of SW 19-53-17-W5M NW 35-52-22-W5M

MONDAY, AUGUST 5, 2019 7 THE EDSON LEADER

### **PUBLIC NOTICE**

SW 2-53-22-W5M SW 21-52-23-W5M SE 3-53-22-W5M SE 20-52-23-W5M SW 3-53-22-W5M NE 20-52-23-W5M SE 4-53-22-W5M SW 20-52-23-W5M NE 4-53-22-W5M NW 17-52-23-W5M NW 4-53-22-W5M NE 18-52-23-W5M SW 4-53-22-W5M SE 18-52-23-W5M SE 5-53-22-W5M SW 18-52-23-W5M SW 5-53-22-W5M SE 13-52-24-W5M Railway Plan 7468T of SE 13-52-24-W5M SE 6-53-22-W5M Plan 5251TR, Block 1, Lot 4 of NW 12 & SW 6-53-22-W5M SW 13-52-24-W5M NW 31-52-22-W5M Desc. Plan 9525366, Block 1, Lot 8 NE 36-52-23-W5M of NW 12-52-24-W5M NW 36-52-23-W5M Plan 5251TR, Block One (1), Lot Three (3) SW 36-52-23-W5M of NW 12-52-24-W5M NE 35-52-23-W5M Plan 5251TR, Block One (1), Lot Two-R (2-R) (Reserve) of NW 12-52-24-W5M SE 35-52-23-W5M SW 35-52-23-W5M Plan 8721549, Block 1, Lot 6 of NW 12-52-24-W5M NW 26-52-23-W5M Desc. Plan 9520629, Lot 7 of NW 12-52-24-W5M NE 27-52-23-W5M Plan 5251TR, Block One (1), Lot Five-R (5-R) SE 27-52-23-W5M (Reserve) of NW 12-52-24-W5M NE 11-52-24-W5M SW 27-52-23-W5M NW 11-52-24-W5M SE 28-52-23-W5M SW 11-52-24-W5M NE 21-52-23-W5M SE 10-52-24-W5M NW 21-52-23-W5M

NF 3-52-24-W5M NW 3-52-24-W5M Plan 2289BS of NW 3-52-24-W5M NE 4-52-24-W5M SE 4-52-24-W5M SW 4-52-24-W5M NW 33-51-24-W5M Plan 3286BU of NW 33-51-24-W5M SW 33-51-24-W5M Railway Plan 7415AH of SW 33-51-24-W5M Railway Plan 1423575, Area 'A' of S 33-51-24-W5M NW 28-51-24-W5M SW 28-51-24-W5M NW 21-51-24-W5M NE 20-51-24-W5M NW 20-51-24-W5M SW 20-51-24-W5M SE 19-51-24-W5M NE 18-51-24-W5M NW 18-51-24-W5M SW 18-51-24-W5M SE 13-51-25-W5M NE 12-51-25-W5M NW 12-51-25-W5M NE 11-51-25-W5M

SE 11-51-25-W5M SW 11-51-25-W5M NW 2-51-25-W5M NE 3-51-25-W5M NW 3-51-25-W5M SW 3-51-25-W5M SE 4-51-25-W5M SW 4-51-25-W5M NW 32-50-25-W5M NE 31-50-25-W5M Descriptive Plan 9926009, Lot 2 of N 31-50-25-W5M Maskuta Creek of NW 31-50-25-W5M Plan 6571KS, Lot A of NW 31-50-25-W5M Plan 8421589, Lot 1A of SW 31-50-25-W5M Plan 9222890, Lot 5 of S 31-50-25-W5M Plan 9221268, Lot 12 of SW 31-50-25-W5M Plan 9221268, Lot 2 of SW 31-50-25-W5M Plan 9221268, Lot 3 of SW 31-50-25-W5M Plan 9221268, Lot 4 of SW 31-50-25-W5M Plan 9221268, Lot 5 of SW 31-50-25-W5M Descriptive Plan 9921661, Lot 1 of NE 25-50-26-W5M Ptn. of NE 25-50-26-W5M Ptn. of SE 36-50-26-W5M

NW 25-50-26-W5M SW 25-50-26-W5M NE 23-50-26-W5M SE 23-50-26-W5M SW 23-50-26-W5M Plan 052 0771, Block 1, Lot 3 of NW 14-50-26-W5M Plan 052 0771, Block 1 & 2, Lot 2 of NW 14-50-26-W5M Plan 052 0771, Block 2, Lot 3, Ptn. NW 14, Ptn. SW 14 & Ptn. SE 15 50-26-W5M W 14-50-26-W5M Plan 052 0771, Block 2, Lot 2 of SE 15-50-26-W5M NE 10-50-26-W5M NW 10-50-26-W5M SE 10-50-26-W5M SW 10-50-26-W5M NW 3-50-26-W5M NE 4-50-26-W5M SE 4-50-26-W5M NE 33-49-26-W5M NW 33-49-26-W5M

Plan 4465RS, Pump Station Site, N 1/2 Ptn.

of NW 33-49-26-W5M

Edson Clinton 300 Edmonton Valemount & **Jaspar ALBERTA** Elve Rivero **Clearwater Darifeld BRITISH** COLUMBIA (Kambops Merritt 市 TRANSMOUNTAIN TRANS MOUNTAN EXPANSION PROJECT Burnaby **OVERALL MAP** COPP Proposed TMEP Kilometre Posts **Chilliwack** O Cities and Towns Abbotsford Active Trans Mountan Pipeline Reactivation Segments Proposed TMEP Centreline Date: Jul 25, 2019 15Q-00020-00\_TMEP\_Overall\_EN\_Rev1.mxd The information contained herein is compiled from various government and industry sources, subject to copyright and includes but is not limited to: Copyright.(c) 2014 Esri; @2019 Department of Natural Resources Canada; @2019 Government of Alberta; @2019 Province of British Columbia.



**18** MONDAY, AUGUST 5, 2019 THE HINTON PARKLANDER

#### **PUBLIC NOTICE**





National Energy Board

# Trans Mountain Pipeline ULC, as General Partner of Trans Mountain Pipeline L.P. Trans Mountain Expansion Project Notice of Proposed Detailed Route Pursuant to Paragraph 34(1)(b) of the National Energy Board Act

**IN THE MATTER OF** the *National Energy Board Act* and the Regulations made thereunder.

**AND IN THE MATTER OF** Certificate of Public Convenience and Necessity OC-065 approving the general route of the Trans Mountain Expansion Project.

AND IN THE MATTER OF an application by Trans Mountain Pipeline ULC, on behalf of Trans Mountain Pipeline L.P., ("Trans Mountain"), respecting the determination and approval of the detailed route for the construction of the Trans Mountain Expansion Project, approximately 1179.9 kilometres in length, commencing at Trans Mountain's Terminal located in Sherwood Park, Alberta to Westridge Marine Terminal located in Burnaby, British Columbia as shown on the adjacent Route Map.

If you anticipate that your lands may be adversely affected by the proposed detailed route of the Trans Mountain Expansion Project, you may oppose the proposed detailed route by filing a written statement of opposition with the National Energy Board (Board) within thirty (30) days of the publication of this notice. The written statement of opposition must set out the nature of your interest in the proposed detailed route and the grounds for your opposition to that route. In light of the previous detailed route processes that were conducted for the Trans Mountain Expansion Project in 2017 and 2018, the Board will only accept statements of opposition that raise concerns regarding a material change in circumstances from the original detailed route processes. A copy of any written statement of opposition to this detailed route must be sent to the following addresses:

National Energy Board Suite 210, 517 Tenth Avenue SW Calgary, Alberta T2R 0A8 Attention: Sheri Young, Secretary

Attention: Sheri Young, Secretary of the Board

Phone: 403-292-4800

Toll Free Fax: 1-877-288-8803 Email: TMX.ProcessHelp@neb-one.gc.ca

Website: www.neb-one.gc.ca

And to:

Trans Mountain Expansion Project Suite 2700, 300 5th Ave SW, Calgary Alberta T2P 5J2, Attention: Alain Parisé, Director, Land Fax: 403-514-6401

Email: TMEP\_Land@transmountain.com

The process for considering statements of opposition will be as follows:

- Previous detailed route decisions, including conditions imposed by the Board, will stand if no statement of opposition is filed in relation to them within thirty (30) days following the publication of this notice. Accordingly, no action on the part of a landowner is required to ensure that Trans Mountain continues to be bound by the conditions in the original detailed route decisions.
- If a written statement of opposition is filed with the Board within thirty (30) days following the publication of this notice, the statement relates to a previous detailed route decision, and the statement raises concerns regarding a material change in circumstances from the original detailed route process, the Board will conduct a review of the previous detailed route decision.
- For detailed route hearings that were in progress on August 30, 2018 and no decision was issued, landowners and Indigenous communities need to register their continued objection by filing a statement of opposition within thirty (30) days following the publication of this notice. The Board will then continue the hearing and may add new process steps, as necessary, to address any valid concerns with respect to changed circumstances.
- Landowners and Indigenous communities that did not file a statement of opposition in the previous detailed route process, whose statement of opposition was rejected or that withdrew their statement of opposition prior to a detailed route hearing, may file a new statement of opposition within thirty (30) days following the publication of this notice. If the statement of opposition raises a material change in circumstances, the Board will hold a hearing to consider those concerns, in relation to any section or part of the pipeline affected by the concerns disclosed in the written statement.

The Board is not required to give any notice, hold any hearing or take any other action with respect to any written statement of opposition filed with the Board and may at any time disregard any such written statement if the person who filed the statement files a notice of withdrawal, or if it appears to the Board that the statement is frivolous, vexatious or is not made in good faith. If the Board determines it appropriate to hold a public hearing, the Board will fix a suitable time

and place for the hearing and will publish a notice of the hearing in at least one issue of a publication in general circulation within the area in which the lands acquired or proposed to be acquired are situated. The Board will also send a notice of the public hearing to each person who has filed a written statement of opposition with the Board. The public hearing will be conducted within the area in which the lands to which the statement relates are situated. The Board, or a person authorized by the Board, may make such inspection of the lands acquired or proposed to be acquired, or affected by, construction of the Trans Mountain Expansion Project, as deemed necessary by the Board.

If the Board determines a public hearing is required, the Board will permit each person who filed a written statement of opposition that met the requirements to make representations and may allow any other interested person to make representations before it as the Board deems proper. The Board will take into account all written statements of opposition and all representations made at the public hearing in determining the best possible route of the pipeline, and the most appropriate methods and timing of construction for the Trans Mountain Expansion. The Board may impose in any approval, such terms and conditions as it considers proper. Where the Board has held a public hearing in respect of any section or part of the Trans Mountain Expansion Project, and has approved or refused to approve the plan, profile and book of reference respecting that section or part, it will forward a copy of its decision and reasons to the Minister and each person who made representations to the Board at the public hearing.

The Board may fix such amount as it deems reasonable in respect of the actual costs reasonably incurred by any person who makes representations to the Board at such a public hearing, and the amount so fixed will be paid forthwith to the person by Trans Mountain.

Copies of the plan, profile and book of reference for the detailed route of the Trans Mountain Expansion Project may be obtained by calling 1-866-514-6700 or emailing info@transmountain.com. You may also view it online at https://www.transmountain.com/detailed-route or in person at:

National Energy Board Library 2nd Floor, 517 Tenth Avenue SW Calgary, Alberta T2R 0A8 Toll Free Telephone: 1-800-899-1265 Information and templates, including a Statement of Opposition form, are also available at www.neb-one.gc.ca/TransMountainExpansion.

A copy of any such written statement of opposition to this detailed route must be sent to the following addresses:

National Energy Board
Suite 210, 517 Tenth Avenue SW
Calgary, Alberta T2R 0A8
Attention: Sheri Young, Secretary of the Board
Toll Free Fax: 1-877-288-8803
Email: TMX.ProcessHelp@neb-one.gc.ca
Website: www.neb-one.gc.ca

And to:

Trans Mountain Expansion Project
Suite 2700, 300 5th Ave SW
Calgary Alberta T2P 5J2
Attention: Alain Parisé, Director, Land
Fax: 403-514-6401
Email: TMEP\_Land@transmountain.com

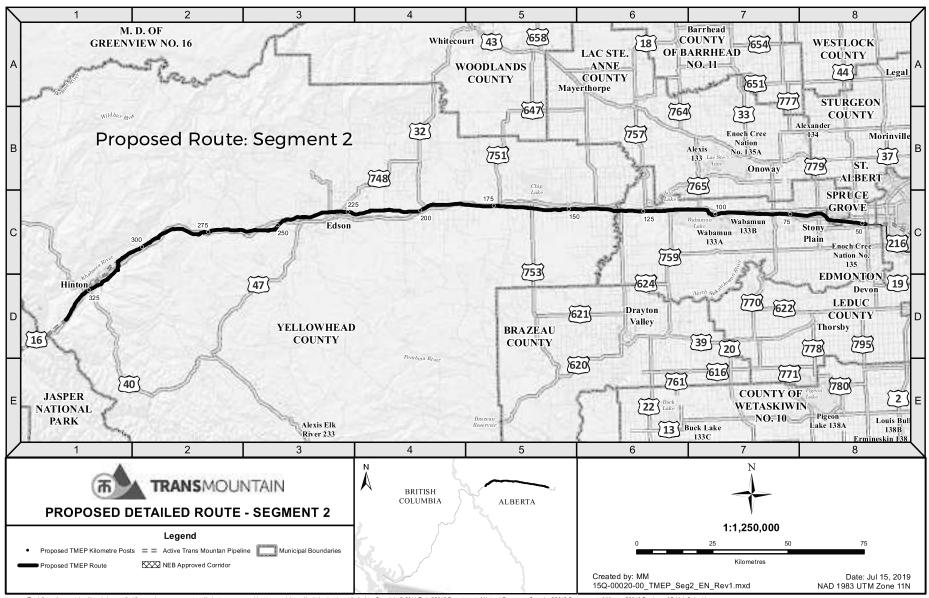
The Board's Alternative Dispute Resolution (ADR) process will be available and communicated by the Board when it is determined a public hearing will be held for your statement of opposition. An ADR process could take the form of a meeting between you and Trans Mountain, which may be facilitated by trained Board staff or by another neutral third party. The facilitator would assist you and Trans Mountain to develop a process that may help to resolve outstanding issues.

For more information or for any questions, you can contact a National Energy Board Process Advisor at 1-800-899-1265 or TMX.ProcessHelp@neb-one.gc.ca.

Should you have any questions concerning this notice, the proposed detailed route, or the Board's detailed route procedures, please contact Trans Mountain at 1-866-454-4717 or info@transmountain.com and a Trans Mountain representative will return your call.

MONDAY, AUGUST 5, 2019 19 THE HINTON PARKLANDER

# **PUBLIC NOTICE**



The information contained herein is compiled from various government and industry sources, subject to copyright and includes but is not limited to: Copyright:© 2014 Earl; ©2019 Department of Natural Resources Canada; ©2019 Government of Alberta; ©2019 Province of British Columbia

#### **Property Identification**

SF 28-52-26-W4M

Plan 1722661, Block 5, Lot 5 of NE 28-52-26-W4M Plan 1722661, Block 5, Lot 4 of NE 28-52-26-W4M NW 28-52-26-W4M

NE 29-52-26-W4M

Plan 5597MC, Block A of NW 29-52-26-W4M

Plan 491TR, Lot C of NW 29-52-26-W4M

Plan 4185RS, Block 1, Lot 1 of NE 30-52-26-W4M Plan 4185RS, Block 1, Lot 2 of NE 30-52-26-W4M

Plan 4185RS, Block 1, Lot 3 of NE 30-52-26-W4M

Plan 4185RS, Block 1, Lot R of NE 30-52-26-W4M

Plan 1775RS, Block C of NE 30-52-26-W4M

Ptn. of NW 30-52-26-W4M

SW 31-52-26-W4M

Plan 0828768, Block 1, Lot 1 of SE 36-52-27-W4M

NE 25-52-27-W4M

SE 36-52-27-W4M

SW 36-52-27-W4M

SE 35-52-27-W4M

SW 35-52-27-W4M

Plan 1223022, Block 5, Lot 2 of SE 34-52-27-W4M Plan 1223022. Block 5. Lot 3 of SE 34-52-27-W4M

Plan 1525617, Block 3, Lot 12 of SW 34-52-27-W4M

Plan 1525617, Block 3, Lot 11 of SW 34-52-27-W4M

Plan 1525617. Block 4. Lot 7 of SW 34-52-27-W4M Plan 1523298, Block 1, Lot 10 of SW 34-52-27-W4M

Plan 1523298, Block 1, Lot 9 of SW 34-52-27-W4M

Plan 1523298, Block 1, Lot 8 of SW 34-52-27-W4M Plan 0020866, Lot 1 of SE 33-52-27-W4M

SE 33-52-27-W4M

Plan 9925234, Block 4, Lot 11B of NE 33-52-27-W4M Plan 9925234, Block 4, Lot 11A of NE 33-52-27-W4M Plan 9925234, Block 4, Lot 12PUL

of NE 33-52-27-W4M

Plan 7722050. Block 4. Lot 12 of NW 33-52-27-W4M Plan 7722050, Block 4, Lot 13 of NW 33-52-27-W4M Plan 1421557, Block 5, Lot 7A of NW 33-52-27-W4M Plan 7722050, Block 5, Lot 7 of NW 33-52-27-W4M

Plan 7722050, Block 5, Lot 5-R of NW 33-52-27-W4M Plan 7722050, Block 5, Lot 4 of NW 33-52-27-W4M

Plan 0123382, Block 5, Lot 2B of NW 33-52-27-W4M Plan 0123382. Block 5. Lot 2A of NW 33-52-27-W4M Plan 7722050, Block 5, Lot 1 of NW 33-52-27-W4M

NF 32-52-27-W4M

Ptn. of NW 32-52-27-W4M Plan 6267R, Railway Right Of Way of NW 32-52-27-W4M

NW 32-52-27-W4M SW 5-53-27-W4M

SE 6-53-27-W4M

NE 6-53-27-W4M NW 6-53-27-W4M

S 1/2 of SW 7-53-27-W4M

Ptn. of SE 12-53-28-W4M

SE 12-53-28-W4M

Plan 9520308, Lot 1 of SW 12-53-28-W4M Filed Plan 1290TR, Pump Station Site

SW 12-53-1-W5N

of SE 12-53-1-W5M

NW 1-53-1-W5M

Plan 0822018, Block 1, Lot 2 of NW 1-53-1-W5M

NE 2-53-1-W5M

NW 2-53-1-W5M NE 3-53-1-W5M

NW 3-53-1-W5M

NF 4-53-1-W5M

NW 4-53-1-W5M Ptn. of NE 5-53-1-W5M

Ptn. of SE 8-53-1-W5M

Plan 8220443, Block 1, Lot 16 of SW 8-53-1-W5M Plan 8220443, Block 1, Lot 17 of SW 8-53-1-W5M Plan 8220443, Block 1, Lot 19 of SW 8-53-1-W5M

Plan 8220443, Block 6, Lot 7 of SW 8-53-1-W5M

Plan 8220443, Block 6, Lot 4 of SW 8-53-1-W5M

Plan 8220443, Block 6, Lot 3 of SW 8-53-1-W5M

Plan 8220443, Block 6, Lot 2 of SW 8-53-1-W5M Plan 8220443, Block 6, Lot 1MR of SW 8-53-1-W5M

SE 7-53-1-W5N

Plan 3984TR, Block A of SE 7-53-1-W5M

Plan 169TR, Block 3 of SW 7-53-1-W5M

Plan 169 T.R., Block 2 of SW 7-53-1-W5M

Plan 8120870, Block 2, Lot 39MR

of SE 12-53-2-W5M Plan 8120870. Block 2. Lot A of SE 12-53-2-W5M

Plan 8120870, Block 2, Lot 30 of SE 12-53-2-W5M Plan 8120870, Block 2, Lot 29 of SE 12-53-2-W5M

Plan 8120870. Block 2. Lot 28 of SE 12-53-2-W5M

Plan 8120870, Block 2, Lot 27 of SE 12-53-2-W5M

Plan 8120870, Block 2, Lot 26 of SE 12-53-2-W5M

Plan 8120870, Block 1, Lot 12 of SE 12-53-2-W5M

Plan 7620086, Block 1, Lot 12 of W 12-53-2-W5M Plan 7620086, Block 4, Lot 10 of W 12-53-2-W5M

Plan 7620086, Block 4, Lot R-4 (Reserve) of W 12-53-2-W5M

Plan 7922398, Block 4, Lot 6A of SW 12-53-2-W5M Plan 7620086, Block 3, Lot 4 of W 12-53-2-W5M

Plan 7620086, Block 3, Lot R-6 (Reserve) of W 12-53-2-W5M

SE 11-53-2-W5M

Descriptive Plan 0024717, Lot 1 of SE 11-53-2-W5M

Plan 0524274, Block 1, Lot 17 of SW 11-53-2-W5M

Plan 8021703, Block 3, Lot 6 of SW 11-53-2-W5M

Plan 8021703, Block 3, Lot 5 of SW 11-53-2-W5M

Plan 8021703. Block 3. Lot 4 of SW 11-53-2-W5M

Plan 8021703, Block 3, Lot 2A of SW 11-53-2-W5M

Plan 8021703, Block 3, Lot 1MR Municipal Reserve of SW 11-53-2-W5M

SE 10-53-2-W5M

SW 10-53-2-W5M

S 1/2 of SE 9-53-2-W5M

N 1/2 of SE 9-53-2-W5M

SW 9-53-2-W5M

Ptn. of SE 8-53-2-W5M

Ptn. of SW 8-53-2-W5M

Ptn. of SE 7-53-2-W5M

Ptn. of SW 7-53-2-W5M Plan 9222931, Lot 1 of SE 12-53-3-W5M

Plan 9222931. Lot 2 of SE 12-53-3-W5M

Ptn. of NE 12-53-3-W5M

Ptn. Lsd 3, 4 & 6, N 1/2 & SE of Lsd 5

of SW 12-53-3-W5M

NW 12-53-3-W5M NE 11-53-3-W5M

**20** MONDAY, AUGUST 5, 2019

Ptn. of NW 14-53-7-W5M

#### **PUBLIC NOTICE**

Plan 0323500. Block 1. Lot 3 of SE 24-53-18-W5M NW 11-53-3-W5M Ptn. of NW 14-53-7-W5M NE 29-53-11-W5M SE 28-53-15-W5M Plan 8021363, Block 1 of NE 10-53-3-W5M NE 15-53-7-W5M NW 29-53-11-W5M S 1/2 of SW 28-53-15-W5M SE 24-53-18-W5M Plan 7921360, Block 3, Lot 26 of S 29-53-15-W5M N 1/2 of NW 15-53-7-W5M N 1/2 of NE 13-53-18-W5M NW 10-53-3-W5M NE 30-53-11-W5M NW 30-53-11-W5M Plan 7921360, Block 3, Lot 24 of S 29-53-15-W5M NW 13-53-18-W5M NW 10-53-3-W5M NE 16-53-7-W5M NW 10-53-3-W5M NW 16-53-7-W5M Ptn. of NE 25-53-12-W5M Plan 7921360, Block 3, Lot 23 of S 29-53-15-W5M NE 14-53-18-W5M Descriptive Plan 0024016. Lot 1 of SW 21-53-7-W5M NW 10-53-3-W5M Ptn. of NW 25-53-12-W5M Plan 7921360. Block 2. Lot 1 of S 29-53-15-W5M NW 14-53-18-W5M Plan 2146AT, Block X of SE 20-53-7-W5M NE 26-53-12-W5M Plan 7921360, Block 2, Lot 6 of S 29-53-15-W5M Ptn. of NE 9-53-3-W5M NE 15-53-18-W5M Plan 1070Al, Ptn. Block (Z) of SE 20-53-7-W5M Ptn. of NW 26-53-12-W5M Plan 7921360, Block 2, Lot 7 of S 29-53-15-W5M NW 15-53-18-W5M NW 9-53-3-W5M NF 16-53-18-W5M Ptn. of NW 9-53-3-W5M NE 17-53-7-W5M Ptn. of NE 27-53-12-W5M Plan 7921360, Block 2, Lot 8 of S 29-53-15-W5M NE 8-53-3-W5M NW 17-53-7-W5M Plan 7921360. Block 2. Lot 9 of SW 29-53-15-W5M Ptn. of NW 27-53-12-W5M NW 16-53-18-W5M NW 8-53-3-W5M Plan 7720875, Lot 1-R (Reserve) of NW 17-53-7-W5M NE 17-53-18-W5M Ptn. of NE 28-53-12-W5M Plan 7921360, Block 2, Lot 10 of S 29-53-15-W5M NF 7-53-3-W5M Pembina River of NW 17-53-7-W5M NW 28-53-12-W5M Plan 7921360, Block 2, Lot 11 of S 29-53-15-W5M SE 17-53-18-W5M NE 18-53-7-W5M Plan 7921360, Block 2, Lot 14PUL of S 29-53-15-W5M Ptn. of NW 7-53-3-W5M NE 29-53-12-W5M SW 17-53-18-W5M Ptn. of SE 19-53-7-W5M NW 29-53-12-W5M SE 18-53-18-W5M Ptn. of NE 12-53-4-W5M SE 30-53-15-W5M Ptn. of NE 12-53-4-W5M SW 19-53-7-W5M NE 30-53-12-W5M SW 30-53-15-W5M Filed Plan 3781HW, Pump Site of SW 18-53-18-W5M SE 31-53-12-W5M Ptn. E 1/2 of NW 12-53-4-W5M Ptn. of SW 19-53-7-W5M Descriptive Plan 0623869, Block 1, Lot 1 Plan 168NY of SW 18-53-18-W5M of SE 25-53-16-W5M Ptn W 1/2 of NW 12-53-4-W5M SF 24-53-8-W5M Plan 9624243, Block 2, Lot 1 of SW 18-53-18-W5M Ptn. of SW 31-53-12-W5M Descriptive Plan 1422232, Block 2, Lot 6 Plan 9823804, Lot B of NW 12-53-4-W5M SW 24-53-8-W5M Plan 1123526, Block 1, Lot 4 of SE 36-53-13-W5M Ptn. of SE 13-53-19-W5M of SE 25-53-16-W5M Ptn. of SE 36-53-13-W5M Plan 7620526, Lot (R) (Reserve) of SE 13-53-19-W5M NE 11-53-4-W5M SE 23-53-8-W5M SW 25-53-16-W5M NW 11-53-4-W5M SW 23-53-8-W5M Ptn. of SE 36-53-13-W5M Plan 7620526. Lot A of SE 13-53-19-W5M Ptn. of NW 24-53-16-W5M Ptn. of SE 13-53-19-W5M NE 10-53-4-W5M SE 22-53-8-W5M Plan 5842KS, Lot A of SE 36-53-13-W5M NE 23-53-16-W5M Ptn. of NE 22-53-8-W5M Plan 3729NY, Lot (B) of SE 36-53-13-W5M Plan 8320018, Lot B of SE 13-53-19-W5M NW 10-53-4-W5M Plan 0120352, Block 2, Lot 3 of NW 23-53-16-W5M NE 9-53-4-W5M NW 22-53-8-W5M Ptn. of SE 36-53-13-W5M SW 13-53-19-W5M NW 23-53-16-W5M NE 21-53-8-W5M SW 36-53-13-W5M NW 12-53-19-W5M Plan 9624104, Block 1, Lot 2 of NE 22-53-16-W5M NE 11-53-19-W5M Desc. Plan 9122412, Lot 1 of E 8-53-4-W5M NW 21-53-8-W5M Plan 0728743, Block 2, Lot 1 of SE 35-53-13-W5M Wolf Creek of NE 22-53-16-W5M Ptn. of SE 17-53-4-W5M Plan 0622220, Block 1, Lot 1 of NW 21-53-8-W5M SE 35-53-13-W5M SE 11-53-19-W5M Ptn. of NE 22-53-16-W5M Ptn. of NE 17-53-4-W5M NE 20-53-8-W5M SW 35-53-13-W5M SW 11-53-19-W5M S 1/2 of NW 22-53-16-W5M NW 17-53-4-W5M NW 20-53-8-W5M SE 34-53-13-W5M NW 2-53-19-W5M SW 22-53-16-W5M Ptn. E 1/2 of 18-53-4-W5M NE 19-53-8-W5M Plan 2981KS, Block (C) of SW 34-53-13-W5M SW 2-53-19-W5M SF 21-53-16-W5M Ptn. E 1/2 of 18-53-4-W5M N 1/2 of SE 19-53-8-W5M Plan 2981KS, Block (A) of SW 34-53-13-W5M Plan 54RS of SE 3-53-19-W5M SW 21-53-16-W5M NW 18-53-4-W5M SW 19-53-8-W5M Plan 0520062. Block 1. Lot 1 of SE 33-53-13-W5M SF 3-53-19-W5M Ptn. Lsd 1 & 8 of 20-53-16-W5M Ptn. of NE 13-53-5-W5M NW 19-53-8-W5M SE 33-53-13-W5M SW 3-53-19-W5M McLeod River of SE 20-53-16-W5M SE 4-53-19-W5M NE 24-53-9-W5M SW 33-53-13-W5M NW 13-53-5-W5M Ptn. Lsd 2.7 & 8 of SE 20-53-16-W5M Plan 0023423, Block 1, Lot 3 of NE 14-53-5-W5M NW 24-53-9-W5M SE 32-53-13-W5M Plan 9521544. Lot 1 of SW 4-53-19-W5M Ptn. Lsd 9, 15 & 10 of NE 20-53-16-W5M E 1/2 of NW 14-53-5-W5M Right of Way Plan 2238MC, Access and Meter NE 23-53-9-W5M SE 5-53-19-W5M Lsd 13 & 14, Ptn. Lsd 11 & 12 of NW 20-53-16-W5M Station of SE 32-53-13-W5M S 1/2 of SW 5-53-19-W5M NW 23-53-9-W5M Plan 8820443, Area "A" & Area "B" N 1/2 of NE 19-53-16-W5M of NW 14-53-5-W5M Plan 7521708, Lot A of SW 32-53-13-W5M NE 22-53-9-W5M SE 6-53-19-W5M E 1/2 of NW 19-53-16-W5M Plan 7820448. Lot P of NW 14-53-5-W5M SW 32-53-13-W5M NW 22-53-9-W5M Ptn. of SW 6-53-19-W5M Plan 9021012. Block 1. Lot 1 of NW 19-53-16-W5M NE 15-53-5-W5M SE 31-53-13-W5M Railway Plan 54RS of SW 6-53-19-W5M NE 21-53-9-W5M W 1/2 of NW 19-53-16-W5M SW 31-53-13-W5M NW 15-53-5-W5M NW 21-53-9-W5M Ptn\_of SW 6-53-19-W5M E 1/2 of NE 24-53-17-W5M Descriptive Plan 0024699, Lot 1 SE 36-53-14-W5M Ptn. of NE 20-53-9-W5M SE 1-53-20-W5M Plan 9521268, Block 2, Lot 2 of NE 24-53-17-W5M of NW 15-53-5-W5M SW 36-53-14-W5M SW 1-53-20-W5M NE 20-53-9-W5M Ptn. of NE 16-53-5-W5M Plan 9521268, Block 2, Lot 1 of NE 24-53-17-W5M Easterly Ptn. of NW 25-53-14-W5M NW 20-53-9-W5M SE 2-53-20-W5M Ptn. of NW 16-53-5-W5M Plan 3731MC of NW 24-53-17-W5M NW 25-53-14-W5M NE 19-53-9-W5M NE 35-52-20-W5M Plan 691AC of NW 24-53-17-W5M Lsd 15 & 16, Ptn. Lsd 9 & 10 of 17-53-5-W5M Ptn of NF 26-53-14-W5M NW 19-53-9-W5M NW 35-52-20-W5M Ptn of NW 24-53-17-W5M Plan 0123370, Lot 2 of NW 17-53-5-W5M NE 26-53-14-W5M NE 24-53-10-W5M NE 34-52-20-W5M Plan 0123370, Lot 1 of NW 17-53-5-W5M Ptn. of NE 23-53-17-W5M NW 26-53-14-W5M SE 3-53-20-W5M NW 24-53-10-W5M NE 18-53-5-W5M Plan 5453NY, Lot (D) of NW 23-53-17-W5M Ptn. of SW 26-53-14-W5M NE 23-53-10-W5M SW 3-53-20-W5M NW 18-53-5-W5M Plan 5453NY, Lot (C) of NW 23-53-17-W5M SE 27-53-14-W5M NW 23-53-10-W5M SE 4-53-20-W5M Plan 7721560, Lot 3 of NE 13-53-6-W5M Plan 5453NY, Lot (B) of NW 23-53-17-W5M NW 22-53-14-W5M NE 22-53-10-W5M SW 4-53-20-W5M Plan 7721560, Lot 1 of NE 13-53-6-W5M Plan 5453NY, Lot (A) of NW 23-53-17-W5M SW 27-53-14-W5M NW 22-53-10-W5M SE 5-53-20-W5M N 1/2 of NW 13-53-6-W5M Ptn. of NE 22-53-17-W5M NE 21-53-14-W5M SW 5-53-20-W5M Ptn. of NE 22-53-17-W5M Railway Plan 6091V of NW 13-53-6-W5M NW 21-53-14-W5M NW 21-53-10-W5M SE 6-53-20-W5M Ptn. N 1/2 of NW 13-53-6-W5M Plan 8371AA, Block (X) of NW 22-53-17-W5M NE 20-53-14-W5M NE 20-53-10-W5M SW 6-53-20-W5M NW 13-53-6-W5M Plan 9622722. Block A. Lot 1 of NE 21-53-17-W5M NW 20-53-14-W5M SE 29-53-10-W5M SE 1-53-21-W5M Plan 4418MC, Lot A of NE 14-53-6-W5M Plan 2071AC, Block (A) of NE 21-53-17-W5M NE 19-53-14-W5M SW 1-53-21-W5M SW 29-53-10-W5M NE 14-53-6-W5M Plan 7720071, Block Nineteen (19), Lot Ninety NW 19-53-14-W5M Plan 722110, Area A (Pump Station Site) SE 2-53-21-W5M Three-R (93-R) of E 21-53-17-W5M Ptn. of NW 14-53-6-W5M Plan 0722111, Area 'A' (Pump Stn Site) of SW 29-53-10-W5M SW 2-53-21-W5M N 1/2 of NW 21-53-17-W5M NE 15-53-6-W5M of NW 19-53-14-W5M SE 30-53-10-W5M SE 3-53-21-W5M Plan 489KS, Block X of NW 21-53-17-W5M Ptn. of NW 15-53-6-W5M Ptn. of NE 24-53-15-W5M SW 30-53-10-W5M SW 3-53-21-W5M Plan 9320119, Block 1, Lot 7 of NE 20-53-17-W5M Ptn. of NE 16-53-6-W5M Ptn. of NE 24-53-15-W5M SE 25-53-11-W5M SE 4-53-21-W5M Plan 1320169, Block 2, Lot 12 of NE 20-53-17-W5M Ptn. of NW 16-53-6-W5M Plan 0223980, Block 1, Lot 2 of NW 24-53-15-W5M SW 25-53-11-W5M NE 33-52-21-W5M Plan 3719ET, Block Two (2), Ptn. Lot Three (3) That Part of NW 16-53-6-W5M Plan 1122507, Block 1, Lot 3 of NW 24-53-15-W5M SE 26-53-11-W5M of NE 20-53-17-W5M NW 33-52-21-W5M Ptn. of NE 17-53-6-W5M Plan 1122507, Block 1, Lot 4 of NW 24-53-15-W5M SE 26-53-11-W5M NE 32-52-21-W5M NW 20-53-17-W5M NW 17-53-6-W5M W 1/2 of NW 24-53-15-W5M SW 26-53-11-W5M NE 19-53-17-W5M NW 32-52-21-W5M Desc. Plan 1022158, Block 1, Lot 2 Plan 1020547, Block 1, Lot 4 of SW 25-53-15-W5M SE 27-53-11-W5M SE 19-53-17-W5M NE 31-52-21-W5M of NE 18-53-6-W5M SE 26-53-15-W5M Plan 1025255, Block 1, Lot 4 of SW 27-53-11-W5M Railway Plan 3998X of NE 31-52-21-W5M Plan 0021462, Block 2, Lot 1 of SW 19-53-17-W5M Desc. Plan 1022158, Block 1, Lot 1 Ptn. of SE 26-53-15-W5M Plan 1025255, Block 1, Lot 3 of SW 27-53-11-W5M SE 31-52-21-W5M Plan 0021458, Lot 12ER of SW 19-53-17-W5M SW 26-53-15-W5M Plan 1025255, Block 1, Lot 1 of SW 27-53-11-W5M Bench Creek of SW 19-53-17-W5M SW 31-52-21-W5M NW 18-53-6-W5M Ptn. of SW 26-53-15-W5M SE 28-53-11-W5M NE 13-53-7-W5M Condominium Plan 0021458 of SW 19-53-17-W5M SE 36-52-22-W5M SE 27-53-15-W5M SW 28-53-11-W5M SW 36-52-22-W5M NW 13-53-7-W5M Condo Plan 0021458, Unit 8 of SW 19-53-17-W5M Descriptive Plan 9220726, Lot 1 of SE 27-53-15-W5M NW 28-53-11-W5M NW 36-52-22-W5M Descriptive Plan 9420627, Lot 1A of NE 14-53-7-W5M Condo Plan 0021458, Unit 9 of SW 19-53-17-W5M Plan 1220632, Block 1, Lot 1 of NE 29-53-11-W5M NE 14-53-7-W5M Condo Plan 0021458, Unit 10 of SW 19-53-17-W5M NE 35-52-22-W5M Plan 0827325, Block 4, Lot 1 of SE 28-53-15-W5M Plan 4065MC, Lot A of NE 29-53-11-W5M

Plan 0021462, Block 1, Lot 1 of SW 19-53-17-W5M

NW 35-52-22-W5M

MONDAY, AUGUST 5, 2019 **21** THE HINTON PARKLANDER

# **PUBLIC NOTICE**

SW 2-53-22-W5M SW 21-52-23-W5M SE 3-53-22-W5M SE 20-52-23-W5M SW 3-53-22-W5M NE 20-52-23-W5M SE 4-53-22-W5M SW 20-52-23-W5M NE 4-53-22-W5M NW 17-52-23-W5M NW 4-53-22-W5M NE 18-52-23-W5M SW 4-53-22-W5M SE 18-52-23-W5M SE 5-53-22-W5M SW 18-52-23-W5M SW 5-53-22-W5M SE 13-52-24-W5M SE 6-53-22-W5M Railway Plan 7468T of SE 13-52-24-W5M SW 6-53-22-W5M Plan 5251TR, Block 1, Lot 4 of NW 12 & SW 13-52-24-W5M NW 31-52-22-W5M Desc. Plan 9525366, Block 1, Lot 8 NE 36-52-23-W5M of NW 12-52-24-W5M NW 36-52-23-W5M Plan 5251TR, Block One (1), Lot Three (3) SW 36-52-23-W5M of NW 12-52-24-W5M NE 35-52-23-W5M Plan 5251TR, Block One (1), Lot Two-R (2-R) (Reserve) of NW 12-52-24-W5M SE 35-52-23-W5M SW 35-52-23-W5M NW 26-52-23-W5M NE 27-52-23-W5M SE 27-52-23-W5M (Reserve) of NW 12-52-24-W5M NE 11-52-24-W5M SW 27-52-23-W5M NW 11-52-24-W5M SE 28-52-23-W5M SW 11-52-24-W5M NE 21-52-23-W5M SE 10-52-24-W5M NW 21-52-23-W5M

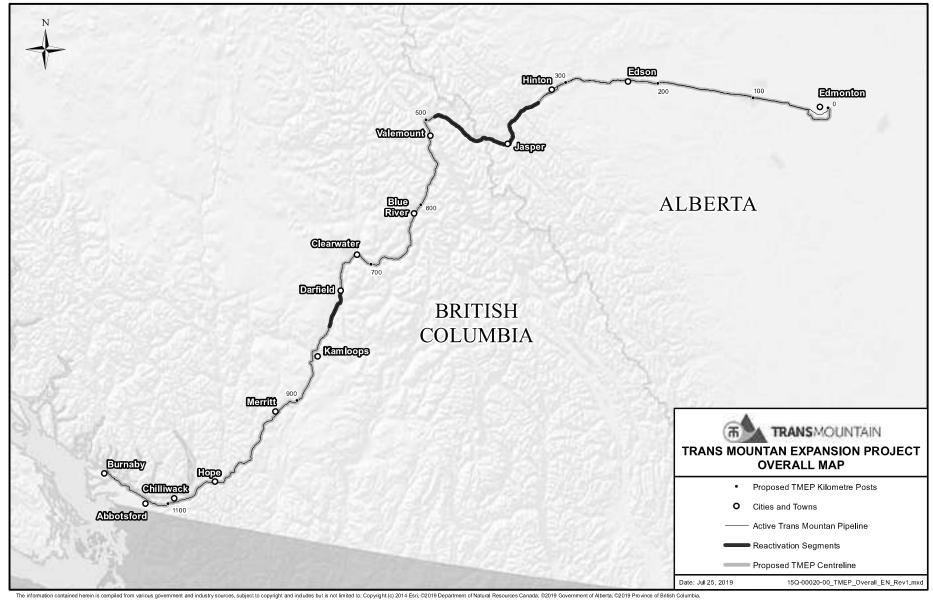
NE 3-52-24-W5M NW 3-52-24-W5M Plan 2289BS of NW 3-52-24-W5M NE 4-52-24-W5M SE 4-52-24-W5M SW 4-52-24-W5M NW 33-51-24-W5M Plan 3286BU of NW 33-51-24-W5M SW 33-51-24-W5M Railway Plan 7415AH of SW 33-51-24-W5M Railway Plan 1423575, Area 'A' of S 33-51-24-W5M NW 28-51-24-W5M SW 28-51-24-W5M NW 21-51-24-W5M NE 20-51-24-W5M NW 20-51-24-W5M SW 20-51-24-W5M Plan 8721549, Block 1, Lot 6 of NW 12-52-24-W5M SE 19-51-24-W5M NE 18-51-24-W5M Desc. Plan 9520629, Lot 7 of NW 12-52-24-W5M Plan 5251TR, Block One (1), Lot Five-R (5-R) NW 18-51-24-W5M SW 18-51-24-W5M SE 13-51-25-W5M NE 12-51-25-W5M NW 12-51-25-W5M NE 11-51-25-W5M

SE 11-51-25-W5M SW 11-51-25-W5M NW 2-51-25-W5M NE 3-51-25-W5M NW 3-51-25-W5M SW 3-51-25-W5M SE 4-51-25-W5M SW 4-51-25-W5M NW 32-50-25-W5M NE 31-50-25-W5M Descriptive Plan 9926009, Lot 2 of N 31-50-25-W5M Maskuta Creek of NW 31-50-25-W5M Plan 6571KS, Lot A of NW 31-50-25-W5M Plan 8421589, Lot 1A of SW 31-50-25-W5M Plan 9222890. Lot 5 of S 31-50-25-W5M Plan 9221268, Lot 12 of SW 31-50-25-W5M Plan 9221268, Lot 2 of SW 31-50-25-W5M Plan 9221268, Lot 3 of SW 31-50-25-W5M Plan 9221268, Lot 4 of SW 31-50-25-W5M Plan 9221268, Lot 5 of SW 31-50-25-W5M Descriptive Plan 9921661, Lot 1 of NE 25-50-26-W5M Ptn. of NE 25-50-26-W5M Ptn. of SE 36-50-26-W5M

NW 25-50-26-W5M SW 25-50-26-W5M NE 23-50-26-W5M SE 23-50-26-W5M SW 23-50-26-W5M Plan 052 0771, Block 1, Lot 3 of NW 14-50-26-W5M Plan 052 0771, Block 1 & 2, Lot 2 of NW 14-50-26-W5M Plan 052 0771, Block 2, Lot 3, Ptn. NW 14, Ptn. SW 14 & Ptn. SE 15 50-26-W5M W 14-50-26-W5M Plan 052 0771, Block 2, Lot 2 of SE 15-50-26-W5M NE 10-50-26-W5M NW 10-50-26-W5M SE 10-50-26-W5M SW 10-50-26-W5M NW 3-50-26-W5M NE 4-50-26-W5M SE 4-50-26-W5M NE 33-49-26-W5M NW 33-49-26-W5M

Plan 4465RS, Pump Station Site, N 1/2 Ptn.

of NW 33-49-26-W5M





# **PUBLIC NOTICE**





National Energy Board

# Trans Mountain Pipeline ULC, as General Partner of Trans Mountain Pipeline L.P. Trans Mountain Expansion Project Notice of Proposed Detailed Route Pursuant to Paragraph 34(1)(b) of the National Energy Board Act

**IN THE MATTER OF** the *National Energy Board Act* and the Regulations made thereunder.

**AND IN THE MATTER OF** Certificate of Public Convenience and Necessity OC-065 approving the general route of the Trans Mountain Expansion Project.

AND IN THE MATTER OF an application by Trans Mountain Pipeline ULC, on behalf of Trans Mountain Pipeline L.P., ("Trans Mountain"), respecting the determination and approval of the detailed route for the construction of the Trans Mountain Expansion Project, approximately 1179.9 kilometres in length, commencing at Trans Mountain's Terminal located in Sherwood Park, Alberta to Westridge Marine Terminal located in Burnaby, British Columbia as shown on the adjacent Route Map.

If you anticipate that your lands may be adversely affected by the proposed detailed route of the Trans Mountain Expansion Project, you may oppose the proposed detailed route by filing a written statement of opposition with the National Energy Board (Board) within thirty (30) days of the publication of this notice. The written statement of opposition must set out the nature of your interest in the proposed detailed route and the grounds for your opposition to that route. In light of the previous detailed route processes that were conducted for the Trans Mountain Expansion Project in 2017 and 2018, the Board will only accept statements of opposition that raise concerns regarding a material change in circumstances from the original detailed route processes. A copy of any written statement of opposition to this detailed route must be sent to the following addresses:

National Energy Board
Suite 210, 517 Tenth Avenue SW
Calgary, Alberta T2R 0A8
Attention: Sheri Young, Secretary of the Board
Phone: 403-292-4800
Toll Free Fax: 1-877-288-8803
Email: TMX.ProcessHelp@neb-one.gc.ca
Website: www.neb-one.gc.ca

And to

Trans Mountain Expansion Project Suite 2700, 300 5th Ave SW Calgary Alberta T2P 5J2, Attention: Alain Parisé, Director, Land Fax: 403-514-6401 Email: TMEP\_Land@transmountain.com

The process for considering statements of opposition will be as follows:

- Previous detailed route decisions, including conditions imposed by the Board, will stand if no statement of opposition is filed in relation to them within thirty (30) days following the publication of this notice. Accordingly, no action on the part of a landowner is required to ensure that Trans Mountain continues to be bound by the conditions in the original detailed route decisions.
- If a written statement of opposition is filed with the Board within thirty (30) days following the publication of this notice, the statement

relates to a previous detailed route decision, and the statement raises concerns regarding a material change in circumstances from the original detailed route process, the Board will conduct a review of the previous detailed route decision.

- For detailed route hearings that were in progress on August 30, 2018
   and no decision was issued, landowners and Indigenous communities
   need to register their continued objection by filing a statement of
   opposition within thirty (30) days following the publication of this
   notice. The Board will then continue the hearing and may add
   new process steps, as necessary, to address any valid concerns
   with respect to changed circumstances.
- Landowners and Indigenous communities that did not file a statement of opposition in the previous detailed route process, whose statement of opposition was rejected or that withdrew their statement of opposition prior to a detailed route hearing, may file a new statement of opposition within thirty (30) days following the publication of this notice. If the statement of opposition raises a material change in circumstances, the Board will hold a hearing to consider those concerns, in relation to any section or part of the pipeline affected by the concerns disclosed in the written statement.

The Board is not required to give any notice, hold any hearing or take any other action with respect to any written statement of opposition filed with the Board and may at any time disregard any such written statement if the person who filed the statement files a notice of withdrawal, or if it appears to the Board that the statement is frivolous, vexatious or is not made in good faith. If the Board determines it appropriate to hold a public hearing, the Board will fix a suitable time and place for the hearing and will publish a notice of the hearing in at least one issue of a publication in general circulation within the area in which the lands acquired or proposed to be acquired are situated. The Board will also send a notice of the public hearing to each person who has filed a written statement of opposition with the Board. The public hearing will be conducted within the area in which the lands to which the statement relates are situated. The Board, or a person authorized by the Board, may make such inspection of the lands acquired or proposed to be acquired, or affected by, construction of the Trans Mountain Expansion Project, as deemed necessary by the Board.

If the Board determines a public hearing is required, the Board will permit each person who filed a written statement of opposition that met the requirements to make representations and may allow any other interested person to make representations before it as the Board deems proper. The Board will take into account all written statements of opposition and all representations made at the public hearing in determining the best possible route of the pipeline, and the most appropriate methods and timing of construction for the Trans Mountain Expansion. The Board may impose in any approval, such terms and conditions as it considers proper. Where the Board has held a public hearing in respect of any section or part of the Trans Mountain Expansion Project, and has approved or refused to approve the plan, profile and book of reference respecting that section or part, it will forward a copy of its decision and reasons to the Minister and each person who made representations to the Board at the public hearing.

The Board may fix such amount as it deems reasonable in respect of the actual costs reasonably incurred by any person who makes representations to the Board at such a public hearing, and the amount so fixed will be paid forthwith to the person by Trans Mountain.

Copies of the plan, profile and book of reference for the detailed route of the Trans Mountain Expansion Project may be obtained by calling 1-866-514-6700 or emailing info@transmountain.com. You may also view it online at https://www.transmountain.com/detailed-route or in person at:

National Energy Board Library 2nd Floor, 517 Tenth Avenue SW Calgary, Alberta T2R 0A8 Toll Free Telephone: 1-800-899-1265

Information and templates, including a Statement of Opposition form, are also available at www.neb-one.gc.ca/TransMountainExpansion.

A copy of any such written statement of opposition to this detailed route must be sent to the following addresses:

National Energy Board
Suite 210, 517 Tenth Avenue SW
Calgary, Alberta T2R 0A8
Attention: Sheri Young, Secretary of the Board
Toll Free Fax: 1-877-288-8803
Email: TMX.ProcessHelp@neb-one.gc.ca
Website: www.neb-one.gc.ca

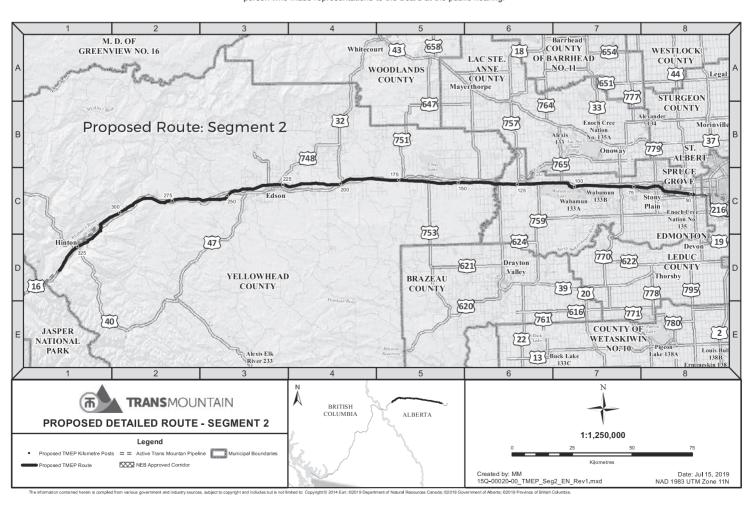
And to:

Trans Mountain Expansion Project Suite 2700, 300 5th Ave SW Calgary Alberta T2P 5J2 Attention: Alain Parisé, Director, Land Fax: 403-514-6401 Email: TMEP\_Land@transmountain.com

The Board's Alternative Dispute Resolution (ADR) process will be available and communicated by the Board when it is determined a public hearing will be held for your statement of opposition. An ADR process could take the form of a meeting between you and Trans Mountain, which may be facilitated by trained Board staff or by another neutral third party. The facilitator would assist you and Trans Mountain to develop a process that may help to resolve outstanding issues.

For more information or for any questions, you can contact a National Energy Board Process Advisor at 1-800-899-1265 or TMX. ProcessHelp@neb-one.gc.ca.

Should you have any questions concerning this notice, the proposed detailed route, or the Board's detailed route procedures, please contact Trans Mountain at 1-866-454-4717 or info@transmountain.com and a Trans Mountain representative will return your call.



# **PUBLIC NOTICE**

#### **Property Identification**

SE 28-52-26-W4M Plan 1722661, Block 5, Lot 5 of NE 28-52-26-W4M Plan 1722661, Block 5, Lot 4 of NE 28-52-26-W4M NW 28-52-26-W4M NE 29-52-26-W4M Plan 5597MC, Block A of NW 29-52-26-W4M Plan 491TR, Lot C of NW 29-52-26-W4M Plan 4185RS, Block 1, Lot 1 of NE 30-52-26-W4M Plan 4185RS, Block 1, Lot 2 of NE 30-52-26-W4M Plan 4185RS, Block 1, Lot 3 of NE 30-52-26-W4M Plan 4185RS, Block 1, Lot R of NE 30-52-26-W4M Plan 1775RS, Block C of NE 30-52-26-W4M Ptn. of NW 30-52-26-W4M SW 31-52-26-W4M Plan 0828768, Block 1, Lot 1 of SE 36-52-27-W4M NE 25-52-27-W4M SE 36-52-27-W4M SW 36-52-27-W4M SE 35-52-27-W4M SW 35-52-27-W4M Plan 1223022, Block 5, Lot 2 of SE 34-52-27-W4M Plan 1223022, Block 5, Lot 3 of SE 34-52-27-W4M Plan 1525617, Block 3, Lot 12 of SW 34-52-27-W4M Plan 1525617, Block 3, Lot 11 of SW 34-52-27-W4M Plan 1525617, Block 4, Lot 7 of SW 34-52-27-W4M Plan 1523298, Block 1, Lot 10 of SW 34-52-27-W4M Plan 1523298, Block 1, Lot 9 of SW 34-52-27-W4M Plan 1523298, Block 1, Lot 8 of SW 34-52-27-W4M Plan 0020866, Lot 1 of SE 33-52-27-W4M SE 33-52-27-W4M Plan 9925234, Block 4, Lot 11B of NE 33-52-27-W4M Plan 9925234, Block 4, Lot 11A of NE 33-52-27-W4M Plan 9925234, Block 4, Lot 12PUL of NE 33-52-27-W4N Plan 7722050, Block 4, Lot 12 of NW 33-52-27-W4M Plan 7722050, Block 4, Lot 13 of NW 33-52-27-W4M Plan 1421557, Block 5, Lot 7A of NW 33-52-27-W4M Plan 7722050, Block 5, Lot 7 of NW 33-52-27-W4M Plan 7722050, Block 5, Lot 5-R of NW 33-52-27-W4M Plan 7722050, Block 5, Lot 4 of NW 33-52-27-W4M Plan 0123382, Block 5, Lot 2B of NW 33-52-27-W4M Plan 0123382, Block 5, Lot 2A of NW 33-52-27-W4M Plan 7722050, Block 5, Lot 1 of NW 33-52-27-W4M NE 32-52-27-W4M Ptn. of NW 32-52-27-W4M Plan 6267R, Railway Right Of Way of NW 32-52-27-W4M NW 32-52-27-W4M SW 5-53-27-W4M SE 6-53-27-W4M NE 6-53-27-W4M NW 6-53-27-W4M S 1/2 of SW 7-53-27-W4M

Ptn. of SE 12-53-28-W4M SE 12-53-28-W4M Plan 9520308, Lot 1 of SW 12-53-28-W4M of SE 12-53-1-W5M SW 12-53-1-W5M

Filed Plan 1290TR, Pump Station Site

NW 1-53-1-W5M NE 2-53-1-W5M

Plan 0822018, Block 1, Lot 2 of NW 1-53-1-W5M

NW 2-53-1-W5M NE 3-53-1-W5M NW 3-53-1-W5M NE 4-53-1-W5M NW 4-53-1-W5M Ptn. of NE 5-53-1-W5M Ptn. of SE 8-53-1-W5M

Plan 8220443, Block 1, Lot 16 of SW 8-53-1-W5M Plan 8220443, Block 1, Lot 17 of SW 8-53-1-W5M Plan 8220443, Block 1, Lot 19 of SW 8-53-1-W5M Plan 8220443, Block 6, Lot 7 of SW 8-53-1-W5M Plan 8220443, Block 6, Lot 4 of SW 8-53-1-W5M Plan 8220443, Block 6, Lot 3 of SW 8-53-1-W5M

Plan 8220443, Block 6, Lot 2 of SW 8-53-1-W5M Plan 8220443, Block 6, Lot 1MR of SW 8-53-1-W5M

SE 7-53-1-W5M

Plan 3984TR, Block A of SE 7-53-1-W5M Plan 169TR, Block 3 of SW 7-53-1-W5M Plan 169 T.R., Block 2 of SW 7-53-1-W5M Plan 8120870, Block 2, Lot 39MR

Plan 8120870, Block 2, Lot A of SE 12-53-2-W5M Plan 8120870, Block 2, Lot 30 of SE 12-53-2-W5M Plan 8120870. Block 2. Lot 29 of SE 12-53-2-W5M Plan 8120870, Block 2, Lot 28 of SE 12-53-2-W5M Plan 8120870. Block 2. Lot 27 of SE 12-53-2-W5M Plan 8120870, Block 2, Lot 26 of SE 12-53-2-W5M Plan 8120870. Block 1. Lot 12 of SE 12-53-2-W5M

Plan 7620086, Block 1, Lot 12 of W 12-53-2-W5M Plan 7620086, Block 4, Lot 10 of W 12-53-2-W5M Plan 7620086, Block 4, Lot R-4 (Reserve)

of W 12-53-2-W5M

Plan 7922398, Block 4, Lot 6A of SW 12-53-2-W5M Plan 7620086, Block 3, Lot 4 of W 12-53-2-W5M Plan 7620086, Block 3, Lot R-6 (Reserve)

SE 11-53-2-W5M

Descriptive Plan 0024717, Lot 1 of SE 11-53-2-W5M Plan 0524274. Block 1. Lot 17 of SW 11-53-2-W5M Plan 8021703, Block 3, Lot 6 of SW 11-53-2-W5M

Plan 8021703 Block 3 Lot 5 of SW 11-53-2-W5M Plan 8021703, Block 3, Lot 4 of SW 11-53-2-W5M Plan 8021703, Block 3, Lot 2A of SW 11-53-2-W5M Plan 8021703, Block 3, Lot 1MR Municipal Reserve of SW 11-53-2-W5M

SE 10-53-2-W5M SW 10-53-2-W5M S 1/2 of SE 9-53-2-W5M N 1/2 of SE 9-53-2-W5M SW 9-53-2-W5M Ptn. of SE 8-53-2-W5M Ptn. of SW 8-53-2-W5M Ptn. of SE 7-53-2-W5M

Plan 9222931, Lot 1 of SE 12-53-3-W5M Plan 9222931. Lot 2 of SE 12-53-3-W5M

Ptn. of NE 12-53-3-W5M Ptn. Lsd 3, 4 & 6, N 1/2 & SE of Lsd 5 of SW 12-53-3-W5M NW 12-53-3-W5M NE 11-53-3-W5M

NW 11-53-3-W5M

Ptn. of SW 7-53-2-W5M

Plan 8021363, Block 1 of NE 10-53-3-W5M

NW 10-53-3-W5M NW 10-53-3-W5M NW 10-53-3-W5M NW 10-53-3-W5M Ptn. of NE 9-53-3-W5M NW 9-53-3-W5M Ptn. of NW 9-53-3-W5M NE 8-53-3-W5M NW 8-53-3-W5M NE 7-53-3-W5M Ptn. of NW 7-53-3-W5M Ptn. of NE 12-53-4-W5M Ptn. of NE 12-53-4-W5M Ptn. E 1/2 of NW 12-53-4-W5M Ptn. W 1/2 of NW 12-53-4-W5M

NE 11-53-4-W5M NW 11-53-4-W5M NE 10-53-4-W5M NW 10-53-4-W5M NF 9-53-4-W5M NW 9-53-4-W5M

Desc. Plan 9122412, Lot 1 of E 8-53-4-W5M

Plan 9823804, Lot B of NW 12-53-4-W5M

Ptn. of SE 17-53-4-W5M Ptn. of NF 17-53-4-W5M NW 17-53-4-W5M Ptn. E 1/2 of 18-53-4-W5M Ptn. E 1/2 of 18-53-4-W5M NW 18-53-4-W5M Ptn. of NE 13-53-5-W5M NW 13-53-5-W5M

Plan 0023423, Block 1, Lot 3 of NE 14-53-5-W5M E 1/2 of NW 14-53-5-W5M

Plan 8820443, Area "A" & Area "B" of NW 14-53-5-W5M Plan 7820448, Lot P of NW 14-53-5-W5M NE 15-53-5-W5M Descriptive Plan 0024699, Lot 1

NW 15-53-5-W5M of NW 15-53-5-W5M Ptn. of NE 16-53-5-W5M Ptn. of NW 16-53-5-W5M

Lsd 15 & 16. Ptn. Lsd 9 & 10 of 17-53-5-W5M Plan 0123370, Lot 2 of NW 17-53-5-W5M Plan 0123370, Lot 1 of NW 17-53-5-W5M

NE 18-53-5-W5M NW 18-53-5-W5M

Plan 7721560, Lot 3 of NE 13-53-6-W5M Plan 7721560, Lot 1 of NE 13-53-6-W5M N 1/2 of NW 13-53-6-W5M Railway Plan 6091V of NW 13-53-6-W5M

Ptn. N 1/2 of NW 13-53-6-W5M

NW 13-53-6-W5M Plan 4418MC, Lot A of NE 14-53-6-W5M

NE 14-53-6-W5M Ptn. of NW 14-53-6-W5M NE 15-53-6-W5M Ptn. of NW 15-53-6-W5M Ptn. of NE 16-53-6-W5M That Part of NW 16-53-6-W5M Ptn. of NE 17-53-6-W5M

Desc. Plan 1022158, Block 1, Lot 2 of NE 18-53-6-W5M Desc. Plan 1022158, Block 1, Lot 1 of NE 18-53-6-W5M

NW 18-53-6-W5M NE 13-53-7-W5M NW 13-53-7-W5M

NW 16-53-7-W5M

NW 17-53-6-W5M

Descriptive Plan 9420627, Lot 1A of NE 14-53-7-W5M

NE 14-53-7-W5M Ptn. of NW 14-53-7-W5M Ptn\_of NW 14-53-7-W5M NE 15-53-7-W5M N 1/2 of NW 15-53-7-W5M NE 16-53-7-W5M

Descriptive Plan 0024016, Lot 1 of SW 21-53-7-W5M

Plan 2146AT, Block X of SE 20-53-7-W5M Plan 1070Al. Ptn. Block (Z) of SE 20-53-7-W5M

NE 17-53-7-W5M NW 17-53-7-W5M

Plan 7720875. Lot 1-R (Reserve) of NW 17-53-7-W5M Pembina River of NW 17-53-7-W5M

NE 18-53-7-W5M Ptn. of SE 19-53-7-W5M SW 19-53-7-W5M Ptn. of SW 19-53-7-W5M SE 24-53-8-W5M SW 24-53-8-W5M SE 23-53-8-W5M SW 23-53-8-W5M SE 22-53-8-W5M Ptn. of NE 22-53-8-W5M NW 22-53-8-W5M

NE 21-53-8-W5M

NW 21-53-8-W5M Plan 0622220, Block 1, Lot 1 of NW 21-53-8-W5M

NE 20-53-8-W5M NW 20-53-8-W5M NE 19-53-8-W5M N 1/2 of SE 19-53-8-W5M SW 19-53-8-W5M NW 19-53-8-W5M NE 24-53-9-W5M NW 24-53-9-W5M NE 23-53-9-W5M NW 23-53-9-W5M NE 22-53-9-W5M NW 22-53-9-W5M NE 21-53-9-W5M NW 21-53-9-W5M Ptn. of NE 20-53-9-W5M NE 20-53-9-W5M NW 20-53-9-W5M NE 19-53-9-W5M NW 19-53-9-W5M NE 24-53-10-W5M

NW 24-53-10-W5M NE 23-53-10-W5M NW 23-53-10-W5M NE 22-53-10-W5M NW 22-53-10-W5M NE 21-53-10-W5M NW 21-53-10-W5M NE 20-53-10-W5M SE 29-53-10-W5M

Plan 722110, Area A (Pump Station Site) of SW 29-53-10-W5M

SE 30-53-10-W5M SW 30-53-10-W5M SE 25-53-11-W5M SW 25-53-11-W5M SE 26-53-11-W5M SE 26-53-11-W5M SW 26-53-11-W5N SE 27-53-11-W5M

SW 29-53-10-W5M

Plan 1025255, Block 1, Lot 4 of SW 27-53-11-W5M Plan 1025255, Block 1, Lot 3 of SW 27-53-11-W5M Plan 1025255, Block 1, Lot 1 of SW 27-53-11-W5M

SE 28-53-11-W5M SW 28-53-11-W5M NW 28-53-11-W5M

Plan 1220632, Block 1, Lot 1 of NE 29-53-11-W5M

Plan 4065MC, Lot A of NE 29-53-11-W5M NE 29-53-11-W5M NW 29-53-11-W5M NE 30-53-11-W5M NW 30-53-11-W5M Ptn. of NE 25-53-12-W5M Ptn. of NW 25-53-12-W5M NE 26-53-12-W5M Ptn. of NW 26-53-12-W5M

Ptn. of NE 27-53-12-W5M Ptn. of NW 27-53-12-W5M Ptn. of NE 28-53-12-W5M NW 28-53-12-W5M NE 29-53-12-W5M NW 29-53-12-W5M

SE 31-53-12-W5M Ptn. of SW 31-53-12-W5M Plan 1123526, Block 1, Lot 4 of SE 36-53-13-W5M

NE 30-53-12-W5M

Ptn. of SE 36-53-13-W5M Ptn. of SE 36-53-13-W5M Plan 5842KS, Lot A of SE 36-53-13-W5M Plan 3729NY, Lot (B) of SE 36-53-13-W5M

Ptn. of SE 36-53-13-W5M SW 36-53-13-W5M

Plan 0728743, Block 2, Lot 1 of SE 35-53-13-W5M

SE 35-53-13-W5M SW 35-53-13-W5M SE 34-53-13-W5M

Plan 2981KS, Block (C) of SW 34-53-13-W5M Plan 2981KS, Block (A) of SW 34-53-13-W5M Plan 0520062, Block 1, Lot 1 of SE 33-53-13-W5M

SW 33-53-13-W5N

SE 32-53-13-W5M

Right of Way Plan 2238MC, Access and Meter Station of SE 32-53-13-W5M Plan 7521708. Lot A of SW 32-53-13-W5M

SW 32-53-13-W5M SE 31-53-13-W5M SW 31-53-13-W5M SE 36-53-14-W5M SW 36-53-14-W5M

Easterly Ptn. of NW 25-53-14-W5M NW 25-53-14-W5N

Ptn. of NE 26-53-14-W5M NE 26-53-14-W5M NW 26-53-14-W5M Ptn. of SW 26-53-14-W5M SE 27-53-14-W5M NW 22-53-14-W5M SW 27-53-14-W5M NE 21-53-14-W5M NW 21-53-14-W5M NE 20-53-14-W5M NW 20-53-14-W5M NE 19-53-14-W5M NW 19-53-14-W5M Plan 0722111, Area 'A' (Pump Stn Site)

of NW 19-53-14-W5M Ptn. of NE 24-53-15-W5M Ptn. of NE 24-53-15-W5M

Plan 0223980, Block 1, Lot 2 of NW 24-53-15-W5M Plan 1122507, Block 1, Lot 3 of NW 24-53-15-W5M Plan 1122507, Block 1, Lot 4 of NW 24-53-15-W5M

W 1/2 of NW 24-53-15-W5M Plan 1020547, Block 1, Lot 4 of SW 25-53-15-W5M

Ptn. of SE 26-53-15-W5M SW 26-53-15-W5M Ptn. of SW 26-53-15-W5M SE 27-53-15-W5M

Descriptive Plan 9220726, Lot 1 of SE 27-53-15-W5M

SW 27-53-15-W5M

Plan 0827325, Block 4, Lot 1 of SE 28-53-15-W5M

SE 28-53-15-W5M S 1/2 of SW 28-53-15-W5M Plan 7921360 Block 3 Lot 26 of S 29-53-15-W5M

Plan 7921360, Block 3, Lot 24 of S 29-53-15-W5M Plan 7921360, Block 3, Lot 23 of S 29-53-15-W5M Plan 7921360, Block 2, Lot 1 of S 29-53-15-W5M Plan 7921360. Block 2. Lot 6 of S 29-53-15-W5M Plan 7921360. Block 2. Lot 7 of S 29-53-15-W5M Plan 7921360, Block 2, Lot 8 of S 29-53-15-W5M Plan 7921360, Block 2, Lot 9 of SW 29-53-15-W5M Plan 7921360, Block 2, Lot 10 of S 29-53-15-W5M Plan 7921360, Block 2, Lot 11 of S 29-53-15-W5M Plan 7921360, Block 2, Lot 14PUL of S 29-53-15-W5M

SE 30-53-15-W5M SW 30-53-15-W5M

Descriptive Plan 0623869, Block 1, Lot 1 of SE 25-53-16-W5M Descriptive Plan 1422232, Block 2, Lot 6

of SE 25-53-16-W5M SW 25-53-16-W5M Ptn. of NW 24-53-16-W5M NE 23-53-16-W5M

Plan 0120352, Block 2, Lot 3 of NW 23-53-16-W5M

NW 23-53-16-W5M

Plan 9624104, Block 1, Lot 2 of NE 22-53-16-W5M

Wolf Creek of NE 22-53-16-W5M Ptn. of NE 22-53-16-W5M S 1/2 of NW 22-53-16-W5M SW 22-53-16-W5M SE 21-53-16-W5M SW 21-53-16-W5M Ptn. Lsd 1 & 8 of 20-53-16-W5M McLeod River of SE 20-53-16-W5M Ptn. Lsd 2.7 & 8 of SE 20-53-16-W5M

Ptn. Lsd 9, 15 & 10 of NE 20-53-16-W5M Lsd 13 & 14, Ptn. Lsd 11 & 12 of NW 20-53-16-W5M N 1/2 of NE 19-53-16-W5M E 1/2 of NW 19-53-16-W5M

Plan 9021012, Block 1, Lot 1 of NW 19-53-16-W5M W 1/2 of NW 19-53-16-W5M

E 1/2 of NE 24-53-17-W5M

Plan 9521268. Block 2. Lot 1 of NE 24-53-17-W5M

Plan 3731MC of NW 24-53-17-W5M Plan 691AC of NW 24-53-17-W5M Ptn. of NW 24-53-17-W5M

Plan 5453NY, Lot (D) of NW 23-53-17-W5M Plan 5453NY, Lot (C) of NW 23-53-17-W5M Plan 5453NY. Lot (B) of NW 23-53-17-W5M Plan 5453NY, Lot (A) of NW 23-53-17-W5M

Ptn. of NE 22-53-17-W5M Ptn. of NE 22-53-17-W5M

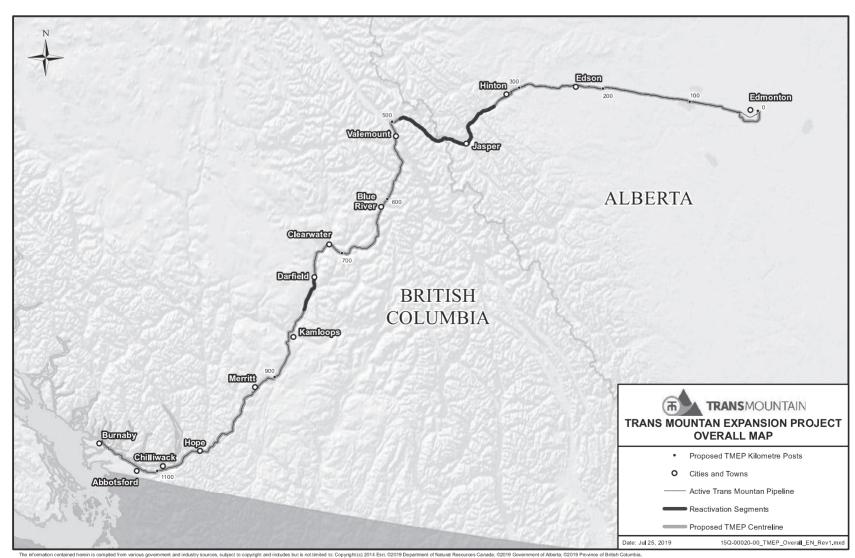
Plan 8371AA, Block (X) of NW 22-53-17-W5M Plan 9622722, Block A, Lot 1 of NE 21-53-17-W5M Plan 2071AC, Block (A) of NE 21-53-17-W5M Plan 7720071, Block Nineteen (19), Lot Ninety Three-R (93-R) of E 21-53-17-W5M

N 1/2 of NW 21-53-17-W5M Plan 489KS Block X of NW 21-53-17-W5M

# **PUBLIC NOTICE**

# **Property Identification**

Plan 9320119, Block 1, Lot 7 of NE 20-53-17-W5M	Railway Plan 54RS of SW 6-53-19-W5M	SW 35-52-23-W5M	SE 13-51-25-W5M
Plan 1320169, Block 2, Lot 12 of NE 20-53-17-W5M	Ptn. of SW 6-53-19-W5M	NW 26-52-23-W5M	NE 12-51-25-W5M
Plan 3719ET, Block Two (2), Ptn. Lot Three (3)	SE 1-53-20-W5M	NE 27-52-23-W5M	NW 12-51-25-W5M
of NE 20-53-17-W5M	SW 1-53-20-W5M	SE 27-52-23-W5M	NE 11-51-25-W5M
NW 20-53-17-W5M	SE 2-53-20-W5M	SW 27-52-23-W5M	SE 11-51-25-W5M
NE 19-53-17-W5M	NE 35-52-20-W5M	SE 28-52-23-W5M	SW 11-51-25-W5M
SE 19-53-17-W5M	NW 35-52-20-W5M	NE 21-52-23-W5M	NW 2-51-25-W5M
Plan 0021462, Block 2, Lot 1 of SW 19-53-17-W5M	NE 34-52-20-W5M	NW 21-52-23-W5M	NE 3-51-25-W5M
Plan 0021458, Lot 12ER of SW 19-53-17-W5M	SE 3-53-20-W5M	SW 21-52-23-W5M	NW 3-51-25-W5M
Bench Creek of SW 19-53-17-W5M	SW 3-53-20-W5M	SE 20-52-23-W5M	SW 3-51-25-W5M
Condominium Plan 0021458 of SW 19-53-17-W5M	SE 4-53-20-W5M	NE 20-52-23-W5M	SE 4-51-25-W5M
Condo Plan 0021458. Unit 8 of SW 19-53-17-W5M	SW 4-53-20-W5M		SW 4-51-25-W5M
Condo Plan 0021458, Unit 9 of SW 19-53-17-W5M		SW 20-52-23-W5M	
Condo Plan 0021458, Unit 10 of SW 19-53-17-W5M	SE 5-53-20-W5M	NW 17-52-23-W5M	NW 32-50-25-W5M
Plan 0021462, Block 1, Lot 1 of SW 19-53-17-W5M	SW 5-53-20-W5M	NE 18-52-23-W5M	NE 31-50-25-W5M
Plan 0323500, Block 1, Lot 3 of SE 24-53-18-W5M	SE 6-53-20-W5M	SE 18-52-23-W5M	Descriptive Plan 9926009, Lot 2 of N 31-50-25-W5M
SE 24-53-18-W5M	SW 6-53-20-W5M	SW 18-52-23-W5M	Maskuta Creek of NW 31-50-25-W5M
	SE 1-53-21-W5M	SE 13-52-24-W5M	
N 1/2 of NE 13-53-18-W5M	SW 1-53-21-W5M	Railway Plan 7468T of SE 13-52-24-W5M	Plan 6571KS, Lot A of NW 31-50-25-W5M
NW 13-53-18-W5M	SE 2-53-21-W5M	Plan 5251TR, Block 1, Lot 4 of NW 12 & SW 13-52-24-W5M	Plan 8421589, Lot 1A of SW 31-50-25-W5M
NE 14-53-18-W5M	SW 2-53-21-W5M	Desc. Plan 9525366, Block 1, Lot 8	Plan 9222890, Lot 5 of S 31-50-25-W5M
NW 14-53-18-W5M	SE 3-53-21-W5M	of NW 12-52-24-W5M	Plan 9221268, Lot 12 of SW 31-50-25-W5M
NE 15-53-18-W5M	SW 3-53-21-W5M	Plan 5251TR, Block One (1), Lot Three (3) of NW 12-52-24-W5M	Plan 9221268, Lot 2 of SW 31-50-25-W5M
NW 15-53-18-W5M	SE 4-53-21-W5M		Plan 9221268, Lot 3 of SW 31-50-25-W5M
NE 16-53-18-W5M	NE 33-52-21-W5M	Plan 5251TR, Block One (1), Lot Two-R (2-R) (Reserve) of NW 12-52-24-W5M	Plan 9221268, Lot 4 of SW 31-50-25-W5M
NW 16-53-18-W5M	NW 33-52-21-W5M	Plan 8721549, Block 1, Lot 6 of NW 12-52-24-W5M	Plan 9221268, Lot 5 of SW 31-50-25-W5M
NE 17-53-18-W5M	NE 32-52-21-W5M	Desc. Plan 9520629, Lot 7 of NW 12-52-24-W5M	Descriptive Plan 9921661, Lot 1
SE 17-53-18-W5M	NW 32-52-21-W5M	Plan 5251TR, Block One (1), Lot Five-R (5-R)	of NE 25-50-26-W5M
SW 17-53-18-W5M	NE 31-52-21-W5M	(Reserve) of NW 12-52-24-W5M	Ptn. of NE 25-50-26-W5M
SE 18-53-18-W5M	Railway Plan 3998X of NE 31-52-21-W5M	NE 11-52-24-W5M	Ptn. of SE 36-50-26-W5M
Filed Plan 3781HW, Pump Site of SW 18-53-18-W5M	SE 31-52-21-W5M	NW 11-52-24-W5M	NW 25-50-26-W5M
Plan 168NY of SW 18-53-18-W5M	SW 31-52-21-W5M	SW 11-52-24-W5M	SW 25-50-26-W5M
Plan 9624243, Block 2, Lot 1 of SW 18-53-18-W5M	SE 36-52-22-W5M	SE 10-52-24-W5M	NE 23-50-26-W5M
Ptn. of SE 13-53-19-W5M	SW 36-52-22-W5M	NE 3-52-24-W5M	SE 23-50-26-W5M
Plan 7620526, Lot (R) (Reserve) of SE 13-53-19-W5M	NW 36-52-22-W5M	NW 3-52-24-W5M	SW 23-50-26-W5M
Plan 7620526, Lot A of SE 13-53-19-W5M	NE 35-52-22-W5M	Plan 2289BS of NW 3-52-24-W5M	Plan 052 0771, Block 1, Lot 3
Ptn. of SE 13-53-19-W5M	NW 35-52-22-W5M	NE 4-52-24-W5M	of NW 14-50-26-W5M
Plan 8320018, Lot B of SE 13-53-19-W5M	SW 2-53-22-W5M		Plan 052 0771, Block 1 & 2, Lot 2
SW 13-53-19-W5M	SE 3-53-22-W5M	SE 4-52-24-W5M SW 4-52-24-W5M	of NW 14-50-26-W5M
NW 12-53-19-W5M	SW 3-53-22-W5M		Plan 052 0771, Block 2, Lot 3, Ptn. NW 14, Ptn. SW 14 & Ptn. SE 15 50-26-W5M
NE 11-53-19-W5M	SE 4-53-22-W5M	NW 33-51-24-W5M	W 14-50-26-W5M
SE 11-53-19-W5M		Plan 3286BU of NW 33-51-24-W5M	Plan 052 0771, Block 2, Lot 2
SW 11-53-19-W5M	NE 4-53-22-W5M	SW 33-51-24-W5M	of SE 15-50-26-W5M
NW 2-53-19-W5M	NW 4-53-22-W5M	Railway Plan 7415AH of SW 33-51-24-W5M	NE 10-50-26-W5M
SW 2-53-19-W5M	SW 4-53-22-W5M	Railway Plan 1423575, Area 'A' of S 33-51-24-W5M	NW 10-50-26-W5M
Plan 54RS of SE 3-53-19-W5M	SE 5-53-22-W5M	NW 28-51-24-W5M	SE 10-50-26-W5M
SE 3-53-19-W5M	SW 5-53-22-W5M	SW 28-51-24-W5M	SW 10-50-26-W5M
	SE 6-53-22-W5M	NW 21-51-24-W5M	NW 3-50-26-W5M
SW 3-53-19-W5M SE 4-53-19-W5M	SW 6-53-22-W5M	NE 20-51-24-W5M	NE 4-50-26-W5M
	NW 31-52-22-W5M	NW 20-51-24-W5M	SE 4-50-26-W5M
Plan 9521544, Lot 1 of SW 4-53-19-W5M	NE 36-52-23-W5M	SW 20-51-24-W5M	NE 33-49-26-W5M
SE 5-53-19-W5M	NW 36-52-23-W5M	SE 19-51-24-W5M	NW 33-49-26-W5M
S 1/2 of SW 5-53-19-W5M	SW 36-52-23-W5M	NE 18-51-24-W5M	
SE 6-53-19-W5M	NE 35-52-23-W5M	NW 18-51-24-W5M	Plan 4465RS, Pump Station Site, N 1/2 Ptn. of NW 33-49-26-W5M
Ptn. of SW 6-53-19-W5M	SE 35-52-23-W5M	SW 18-51-24-W5M	3 00 .0 20 //0/!!





Page 18 Community Voice August 6, 2019

#### **PUBLIC NOTICE**





National Energy Board

Trans Mountain Pipeline ULC, as General Partner of Trans Mountain Pipeline L.P.
Trans Mountain Expansion Project
Notice of Proposed Detailed Route
Pursuant to Paragraph 34(1)(b) of the National Energy Board Act

IN THE MATTER OF the National Energy Board Act and the Regulations made thereunder.

AND IN THE MATTER OF Certificate of Public Convenience and Necessity OC-065 approving the general route of the Trans Mountain Expansion Project.

AND IN THE MATTER OF an application by Trans Mountain Pipeline ULC, on behalf of Trans Mountain Pipeline L.P., ("Trans Mountain"), respecting the determination and approval of the detailed route for the construction of the Trans Mountain Expansion Project, approximately 1179.9 kilometres in length, commencing at Trans Mountain's Terminal located in Sherwood Park, Alberta to Westridge Marine Terminal located in Burnaby, British Columbia as shown on the adjacent Route Map.

If you anticipate that your lands may be adversely affected by the proposed detailed route of the Trans Mountain Expansion Project, you may oppose the proposed detailed route by filing a written statement of opposition with the National Energy Board (Board) within thirty (30) days of the publication of this notice. The written statement of opposition must set out the nature of your interest in the proposed detailed route and the grounds for your opposition to that route. In light of the previous detailed route processes that were conducted for the Trans Mountain Expansion Project in 2017 and 2018, the Board will only accept statements of opposition that raise concerns regarding a material change in circumstances from the original detailed route processes. A copy of any written statement of opposition to this detailed route must be sent to the following addresses:

National Energy Board Suite 210, 517 Tenth Avenue SW Calgary, Alberta T2R 0A8 Attention: Sheri Young, Secretary of the Board Phone: 403-292-4800

Toll Free Fax: 1-877-288-8803 Email: TMX.ProcessHelp@neb-one.gc.ca

Website: www.neb-one.gc.ca

And to:

Trans Mountain Expansion Project
Suite 2700, 300 5th Ave SW
Calgary Alberta T2P 5J2,
Attention: Alain Parisé, Director, Land
Fax: 403-514-6401
Email: TMEP\_Land@transmountain.com

The process for considering statements of opposition will be as follows:

- Previous detailed route decisions, including conditions imposed by the Board, will stand if no statement of opposition is filed in relation to them within thirty (30) days following the publication of this notice. Accordingly, no action on the part of a landowner is required to ensure that Trans Mountain continues to be bound by the conditions in the original detailed route decisions.
- If a written statement of opposition is filed with the Board within thirty (30) days following the publication of this notice, the statement relates to a previous detailed route decision, and the statement raises concerns regarding a material change in circumstances from the original detailed route process, the Board will conduct a review of the previous detailed route decision.
- For detailed route hearings that were in progress on August 30, 2018 and no decision was issued, landowners and Indigenous communities need to register their continued objection by filing a statement of opposition within thirty (30) days following the publication of this notice. The Board will then continue the hearing and may add new process steps, as necessary, to address any valid concerns with respect to changed circumstances.
- Landowners and Indigenous communities that did not file a statement of opposition in the previous detailed route process, whose statement of opposition was rejected or that withdrew their statement of opposition prior to a detailed route hearing, may file a new

statement of opposition within thirty (30) days following the publication of this notice. If the statement of opposition raises a material change in circumstances, the Board will hold a hearing to consider those concerns, in relation to any section or part of the pipeline affected by the concerns disclosed in the written statement.

The Board is not required to give any notice, hold any hearing or take any other action with respect to any written statement of opposition filed with the Board and may at any time disregard any such written statement if the person who filed the statement files a notice of withdrawal, or if it appears to the Board that the statement is frivolous, vexatious or is not made in good faith. If the Board determines it appropriate to hold a public hearing, the Board will fix a suitable time and place for the hearing and will publish a notice of the hearing in at least one issue of a publication in general circulation within the area in which the lands acquired or proposed to be acquired are situated. The Board will also send a notice of the public hearing to each person who has filed a written statement of opposition with the Board. The public hearing will be conducted within the area in which the lands to which the statement relates are situated. The Board, or a person authorized by the Board, may make such inspection of the lands acquired or proposed to be acquired, or affected by, construction of the Trans Mountain Expansion Project, as deemed necessary by the Board.

If the Board determines a public hearing is required, the Board will permit each person who filed a written statement of opposition that met the requirements to make representations and may allow any other interested person to make representations before it as the Board deems proper. The Board will take into account all written statements of opposition and all representations made at the public hearing in determining the best possible route of the pipeline, and the most appropriate methods and timing of construction for the Trans

August 6, 2019 **Community Voice Page 19** 

#### **PUBLIC NOTICE**

Mountain Expansion. The Board may impose in any approval, such terms and conditions as it considers proper. Where the Board has held a public hearing in respect of any section or part of the Trans Mountain Expansion Project, and has approved or refused to approve the plan, profile and book of reference respecting that section or part, it will forward a copy of its decision and reasons to the Minister and each person who made representations to the Board at the public hearing.

The Board may fix such amount as it deems reasonable in respect of the actual costs reasonably incurred by any person who makes representations to the Board at such a public hearing, and the amount so fixed will be paid forthwith to the person by Trans Mountain.

Copies of the plan, profile and book of reference for the detailed route of the Trans Mountain Expansion Project may be obtained by calling 1-866-514-6700 or emailing info@transmountain.com. You may also view it online at https://www.transmountain.com/ detailed-route or in person at:

National Energy Board Library 2nd Floor, 517 Tenth Avenue SW Calgary, Alberta T2R 0A8

Toll Free Telephone: 1-800-899-1265

Information and templates, including a Statement of Opposition form, are also available at www.neb-one.gc.ca/ TransMountainExpansion.

A copy of any such written statement of opposition to this detailed route must be sent to the following addresses:

National Energy Board Suite 210, 517 Tenth Avenue SW Calgary, Alberta T2R 0A8

Attention: Sheri Young, Secretary of the Board

Toll Free Fax: 1-877-288-8803

Email: TMX.ProcessHelp@neb-one.gc.ca

Website: www.neb-one.gc.ca

And to:

Trans Mountain Expansion Project Suite 2700, 300 5th Ave SW Calgary Alberta T2P 5J2

Attention: Alain Parisé, Director, Land

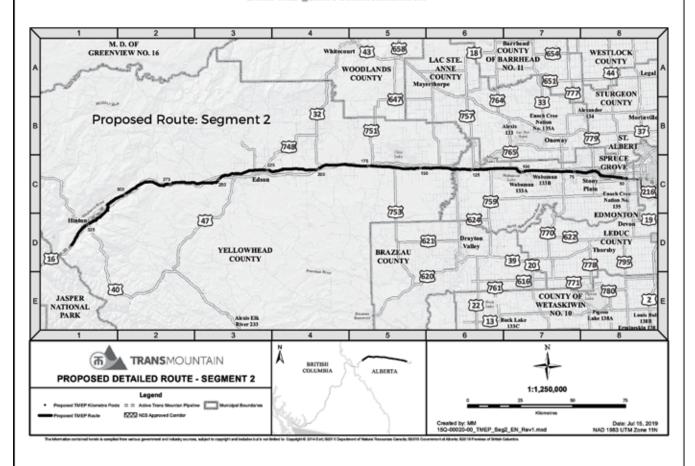
Fax: 403-514-6401

Email: TMEP Land@transmountain.com

The Board's Alternative Dispute Resolution (ADR) process will be available and communicated by the Board when it is determined a public hearing will be held for your statement of opposition. An ADR process could take the form of a meeting between you and Trans Mountain, which may be facilitated by trained Board staff or by another neutral third party. The facilitator would assist you and Trans Mountain to develop a process that may help to resolve outstanding issues.

For more information or for any questions, you can contact a National Energy Board Process Advisor at 1-800-899-1265 or TMX. ProcessHelp@neb-one.gc.ca.

Should you have any questions concerning this notice, the proposed detailed route, or the Board's detailed route procedures, please contact Trans Mountain at 1-866-454-4717 or info@transmountain.com and a Trans Mountain representative will return your call.



Page 20 Community Voice August 6, 2019

#### **PUBLIC NOTICE**

of NW 33-52-27-W4M

Plan 7722050, Block 5, Lot 7 of NW 33-52-27-W4M

Plan 7722050. Block 5. Lot 5-R

of NW 33-52-27-W4M

Plan 7722050, Block 5, Lot 4

of NW 33-52-27-W4M

Plan 0123382, Block 5, Lot 2B Plan 8120870, Block 2, Lot 27 SE 28-52-26-W4M of NW 33-52-27-W4M of SE 12-53-2-W5M Plan 1722661, Block 5, Lot 5 Plan 0123382, Block 5, Lot 2A Plan 8120870, Block 2, Lot 26 of NE 28-52-26-W4M of NW 33-52-27-W4M of SE 12-53-2-W5M Plan 1722661, Block 5, Lot 4 of NE 28-52-26-W4M Plan 7722050. Block 5. Lot 1 Plan 8120870, Block 1, Lot 12 of NW 33-52-27-W4M of SE 12-53-2-W5M NW 28-52-26-W4M NE 32-52-27-W4M Plan 7620086, Block 1, Lot 12 NE 29-52-26-W4M of W 12-53-2-W5M Ptn. of NW 32-52-27-W4M Plan 5597MC, Block A of NW 29-52-26-W4M Plan 7620086, Block 4, Lot 10 Plan 6267R, Railway Right Of Way Plan 491TR. Lot C of NW 29-52-26-W4M of W 12-53-2-W5M of NW 32-52-27-W4M Plan 4185RS, Block 1, Lot 1 Plan 7620086, Block 4, Lot R-4 (Reserve) NW 32-52-27-W4M of NE 30-52-26-W4M of W 12-53-2-W5M SW 5-53-27-W4M Plan 4185RS, Block 1, Lot 2 Plan 7922398, Block 4, Lot 6A SE 6-53-27-W4M of NE 30-52-26-W4M of SW 12-53-2-W5M Plan 4185RS, Block 1, Lot 3 NE 6-53-27-W4M of NE 30-52-26-W4M NW 6-53-27-W4M Plan 7620086, Block 3, Lot R-6 (Reserve) Plan 4185RS, Block 1, Lot R \$ 1/2 of SW 7-53-27-W4M of W 12-53-2-W5M of NE 30-52-26-W4M Ptn. of SE 12-53-28-W4M SE 11-53-2-W5M Plan 1775RS, Block C Descriptive Plan 0024717, Lot 1 SE 12-53-28-W4M of NE 30-52-26-W4M of SE 11-53-2-W5M Plan 9520308, Lot 1 of SW 12-53-28-W4M Ptn. of NW 30-52-26-W4M Plan 0524274, Block 1, Lot 17 Filed Plan 1290TR, Pump Station Site SW 31-52-26-W4M of SW 11-53-2-W5M of SE 12-53-1-W5M Plan 0828768, Block 1, Lot 1 Plan 8021703, Block 3, Lot 6 SW 12-53-1-W5M of SE 36-52-27-W4M of SW 11-53-2-W5M NW 1-53-1-W5M NF 25-52-27-W4M Plan 8021703, Block 3, Lot 5 Plan 0822018, Block 1, Lot 2 of NW 1-53-1-W5M SE 36-52-27-W4M of SW 11-53-2-W5M NE 2-53-1-W5M Plan 8021703, Block 3, Lot 4 SW 36-52-27-W4M of SW 11-53-2-W5M NW 2-53-1-W5M SE 35-52-27-W4M Plan 8021703, Block 3, Lot 2A NE 3-53-1-W5M SW 35-52-27-W4M of SW 11-53-2-W5M NW 3-53-1-W5M Plan 1223022, Block 5, Lot 2 NE 4-53-1-W5M of SE 34-52-27-W4M Reserve of SW 11-53-2-W5M Plan 1223022, Block 5, Lot 3 NW 4-53-1-W5M SE 10-53-2-W5M of SE 34-52-27-W4M Ptn. of NE 5-53-1-W5M SW 10-53-2-W5M Plan 1525617, Block 3, Lot 12 Ptn. of SE 8-53-1-W5M S 1/2 of SE 9-53-2-W5M of SW 34-52-27-W4M Plan 8220443, Block 1, Lot 16 Plan 1525617, Block 3, Lot 11 N 1/2 of SE 9-53-2-W5M of SW 8-53-1-W5M of SW 34-52-27-W4M SW 9-53-2-W5M Plan 8220443, Block 1, Lot 17 Plan 1525617, Rinck 4, Lot 7 Ptn. of SE 8-53-2-W5M of SW 34-52-27-W4M Plan 8220443, Block 1, Lot 19 Ptn. of SW 8-53-2-W5M Plan 1523298, Block 1, Lot 10 of SW 8-53-1-W5M Ptn. of SE 7-53-2-W5M of SW 34-52-27-W4M Plan 8220443, Block 6, Lot 7 Ptn. of SW 7-53-2-W5M Plan 1523298, Block 1, Lot 9 of SW 8-53-1-W5M of SW 34-52-27-W4M Plan 9222931, Lot 1 of SE 12-53-3-W5M Plan 8220443, Block 6, Lot 4 Plan 1523298, Block 1, Lot 8 Plan 9222931, Lot 2 of SE 12-53-3-W5M of SW 8-53-1-W5M of SW 34-52-27-W4M Ptn. of NE 12-53-3-W5M Plan 8220443. Block 6, Lot 3 Plan 0020866, Lot 1 Ptn. Lsd 3. 4 & 6. N 1/2 & SE of Lsd 5 of SW 8-53-1-W5M of SE 33-52-27-W4M of SW 12-53-3-W5M Plan 8220443, Block 6, Lot 2 SE 33-52-27-W4M NW 12-53-3-W5M of SW 8-53-1-W5M Plan 9925234. Rinck 4. Lot 11R. Plan 8220443, Block 6, Lot 1MR NE 11-53-3-W5M of NE 33-52-27-W4M of SW 8-53-1-W5M NW 11-53-3-W5M Plan 9925234, Block 4, Lot 11A of NE 33-52-27-W4M Plan 3984TR, Block A of SE 7-53-1-W5M NW 10-53-3-W5M Plan 9925234, Block 4, Lot 12PUL Plan 169TR, Block 3 of SW 7-53-1-W5M of NE 33-52-27-W4M NW 10-53-3-W5M Plan 169 T.R., Block 2 of SW 7-53-1-W5M Plan 7722050, Block 4, Lot 12 NW 10-53-3-W5M of NW 33-52-27-W4M Plan 8120870, Block 2, Lot 39MR NW 10-53-3-W5M Plan 7722050, Block 4, Lot 13 of SE 12-53-2-W5M Ptn. of NE 9-53-3-W5M of NW 33-52-27-W4M Plan 8120870, Block 2, Lot A NW 9-53-3-W5M of SE 12-53-2-W5M Plan 1421557, Block 5, Lot 7A

Plan 8120870, Block 2, Lot 30

Plan 8120870, Block 2, Lot 29

Plan 8120870, Block 2, Lot 28

of SE 12-53-2-W5M

of SE 12-53-2-W5M

of SE 12-53-2-W5M

Ptn. of NE 12-53-4-W5M Ptn. E 1/2 of NW 12-53-4-W5M Ptn W 1/2 of NW 12-53-4-W5M Plan 9823804, Lot B of NW 12-53-4-W5M NE 11-53-4-W5M NW 11-53-4-W5M NE 10-53-4-W5M NW 10-53-4-W5M NE 9-53-4-W5M NW 9-53-4-W5M Desc. Plan 9122412. Lot 1 of E 8-53-4-W5M Ptn. of SE 17-53-4-W5M Plan 7620086, Block 3, Lot 4 of W 12-53-2-W5M Ptn. of NE 17-53-4-W5M NW 17-53-4-W5M Ptn. E 1/2 of 18-53-4-W5M Ptn. E 1/2 of 18-53-4-W5M NW 18-53-4-W5M Ptn. of NE 13-53-5-W5M NW 13-53-5-W5M Plan 0023423, Block 1, Lot 3 of NE 14-53-5-W5M E 1/2 of NW 14-53-5-W5M Plan 8820443, Area "A" & Area "B" of NW 14-53-5-W5M Plan 7820448, Lot P of NW 14-53-5-W5M NE 15-53-5-W5M NW 15-53-5-W5M Plan 8021703, Block 3, Lot 1MR Municipal Descriptive Plan 0024699, Lot 1 of NW 15-53-5-W5M Ptn. of NE 16-53-5-W5M Ptn. of NW 16-53-5-W5M Lsd 15 & 16. Ptn. Lsd 9 & 10 of 17-53-5-W5M Plan 0123370. Lot 2 of NW 17-53-5-W5M Plan 0123370, Lot 1 of NW 17-53-5-W5M NE 18-53-5-W5M NW 18-53-5-W5M Plan 7721560. Lot 3 of NE 13-53-6-W5M Plan 7721560. Lot 1 of NE 13-53-6-W5M N 1/2 of NW 13-53-6-W5M Railway Plan 6091V of NW 13-53-6-W5M Ptn. N 1/2 of NW 13-53-6-W5M NW 13-53-6-W5M Plan 4418MC, Lot A of NE 14-53-6-W5M NE 14-53-6-W5M Ptn. of NW 14-53-6-W5M NE 15-53-6-W5M Plan 8021363, Block 1 of NE 10-53-3-W5M Ptn. of NW 15-53-6-W5M Ptn. of NE 16-53-6-W5M Ptn. of NW 16-53-6-W5M That Part of NW 16-53-6-W5M Ptn. of NE 17-53-6-W5M NW 17-53-6-W5M Desc. Plan 1022158, Block 1, Lot 2 Ptn. of NW 9-53-3-W5M of NE 18-53-6-W5M NE 8-53-3-W5M Desc. Plan 1022158, Block 1, Lot 1 NW 8-53-3-W5M of NE 18-53-6-W5M NW 18-53-6-W5M NE 7-53-3-W5M NE 13-53-7-W5M Ptn. of NW 7-53-3-W5M NW 13-53-7-W5M Ptn. of NE 12-53-4-W5M

August 6, 2019 Community Voice Page 21

PUBLIC NOTICE		Property Identification	
Descriptive Plan 9420627, Lot 1A of NE 14-53-7-W5M	NW 21-53-10-W5M	SE 33-53-13-W5M	Plan 7921360, Block 2, Lot 7 of S 29-53-15-W5M
NE 14-53-7-W5M	NE 20-53-10-W5M	SW 33-53-13-W5M	Plan 7921360, Block 2, Lot 8
Ptn. of NW 14-53-7-W5M	SE 29-53-10-W5M	SE 32-53-13-W5M	of S 29-53-15-W5M
Ptn. of NW 14-53-7-W5M	SW 29-53-10-W5M	Right of Way Plan 2238MC, Access and Meter Station of SE 32-53-13-W5M	Plan 7921360, Block 2, Lot 9
NE 15-53-7-W5M	Plan 722110, Area A (Pump Station Site) of SW 29-53-10-W5M	Plan 7521708, Lot A of SW 32-53-13-W5M	of SW 29-53-15-W5M
N 1/2 of NW 15-53-7-W5M	SE 30-53-10-W5M	SW 32-53-13-W5M	Plan 7921360, Block 2, Lot 10 of \$ 29-53-15-W5M
NE 16-53-7-W5M	SW 30-53-10-W5M	SE 31-53-13-W5M	Plan 7921360, Block 2, Lot 11
NW 16-53-7-W5M	SE 25-53-11-W5M	SW 31-53-13-W5M	of S 29-53-15-W5M
Descriptive Plan 0024016, Lot 1	SW 25-53-11-W5M	SE 36-53-14-W5M	Plan 7921360, Block 2, Lot 14PUL
of SW 21-53-7-W5M	SE 26-53-11-W5M	SW 36-53-14-W5M	of S 29-53-15-W5M
Plan 2146AT, Block X of SE 20-53-7-W5M	SE 26-53-11-W5M	Easterly Ptn. of NW 25-53-14-W5M	SE 30-53-15-W5M
Plan 1070Al, Ptn. Block (Z) of SE 20-53-7-W5M	SW 26-53-11-W5M	NW 25-53-14-W5M	SW 30-53-15-W5M
NE 17-53-7-W5M	SE 27-53-11-W5M	Ptn. of NE 26-53-14-W5M	Descriptive Plan 0623869, Block 1, Lot 1 of SE 25-53-16-W5M
NW 17-53-7-W5M	Plan 1025255, Block 1, Lot 4	NE 26-53-14-W5M	Descriptive Plan 1422232, Block 2, Lot 6
Plan 7720875, Lot 1-R (Reserve) of NW 17-53-7-W5M	of SW 27-53-11-W5M	NW 26-53-14-W5M	of SE 25-53-16-W5M
Pembina River of NW 17-53-7-W5M	Plan 1025255, Block 1, Lot 3 of SW 27-53-11-W5M	Ptn. of SW 26-53-14-W5M	SW 25-53-16-W5M
NE 18-53-7-W5M	Plan 1025255, Block 1, Lot 1	SE 27-53-14-W5M	Ptn. of NW 24-53-16-W5M
Ptn. of SE 19-53-7-W5M	of SW 27-53-11-W5M	NW 22-53-14-W5M	NE 23-53-16-W5M
SW 19-53-7-W5M	SE 28-53-11-W5M	SW 27-53-14-W5M	Plan 0120352, Block 2, Lot 3
Ptn. of SW 19-53-7-W5M	SW 28-53-11-W5M	NE 21-53-14-W5M	of NW 23-53-16-W5M NW 23-53-16-W5M
SE 24-53-8-W5M	NW 28-53-11-W5M	NW 21-53-14-W5M	Plan 9624104, Block 1, Lot 2
SW 24-53-8-W5M	Plan 1220632, Block 1, Lot 1 of NE 29-53-11-W5M	NE 20-53-14-W5M	of NE 22-53-16-W5M
SE 23-53-8-W5M	Plan 4065MC, Lot A of NE 29-53-11-W5M	NW 20-53-14-W5M NE 19-53-14-W5M	Wolf Creek of NE 22-53-16-W5M
SW 23-53-8-W5M	NE 29-53-11-W5M	NW 19-53-14-W5M	Ptn. of NE 22-53-16-W5M
SE 22-53-8-W5M	NW 29-53-11-W5M	Plan 0722111, Area 'A' (Pump Stn Site)	S 1/2 of NW 22-53-16-W5M
Ptn. of NE 22-53-8-W5M	NE 30-53-11-W5M	of NW 19-53-14-W5M	SW 22-53-16-W5M
NW 22-53-8-W5M	NW 30-53-11-W5M	Ptn. of NE 24-53-15-W5M	SE 21-53-16-W5M
NE 21-53-8-W5M	Ptn. of NE 25-53-12-W5M	Ptn. of NE 24-53-15-W5M	SW 21-53-16-W5M
NW 21-53-8-W5M	Ptn. of NW 25-53-12-W5M	Plan 0223980, Block 1, Lot 2	Ptn. Lsd 1 & 8 of 20-53-16-W5M
Plan 0622220, Block 1, Lot 1 of NW 21-53-8-W5M	NE 26-53-12-W5M	of NW 24-53-15-W5M	McLeod River of SE 20-53-16-W5M
NE 20-53-8-W5M	Ptn. of NW 26-53-12-W5M	Plan 1122507, Block 1, Lot 3 of NW 24-53-15-W5M	Ptn. Lsd 2,7 & 8 of SE 20-53-16-W5M
NW 20-53-8-W5M	Ptn. of NE 27-53-12-W5M	Plan 1122507, Block 1, Lot 4	Ptn. Lsd 9, 15 & 10 of NE 20-53-16-W5M
NE 19-53-8-W5M	Ptn. of NW 27-53-12-W5M	of NW 24-53-15-W5M	Lsd 13 & 14, Ptn. Lsd 11 & 12 of NW 20-53-16-W5M
N 1/2 of SE 19-53-8-W5M	Ptn. of NE 28-53-12-W5M	W 1/2 of NW 24-53-15-W5M	N 1/2 of NE 19-53-16-W5M
SW 19-53-8-W5M	NW 28-53-12-W5M	Plan 1020547, Block 1, Lot 4	E 1/2 of NW 19-53-16-W5M
NW 19-53-8-W5M	NE 29-53-12-W5M	of SW 25-53-15-W5M	Plan 9021012, Block 1, Lot 1
NE 24-53-9-W5M	NW 29-53-12-W5M	SE 26-53-15-W5M Ptn. of SE 26-53-15-W5M	of NW 19-53-16-W5M
NW 24-53-9-W5M	NE 30-53-12-W5M	SW 26-53-15-W5M	W 1/2 of NW 19-53-16-W5M
NE 23-53-9-W5M	SE 31-53-12-W5M	Ptn. of SW 26-53-15-W5M	E 1/2 of NE 24-53-17-W5M
NW 23-53-9-W5M	Ptn. of SW 31-53-12-W5M	SE 27-53-15-W5M	Plan 9521268, Block 2, Lot 2
NE 22-53-9-W5M	Plan 1123526, Block 1, Lot 4 of SE 36-53-13-W5M	Descriptive Plan 9220726, Lot 1	of NE 24-53-17-W5M Plan 9521268. Block 2, Lot 1
NW 22-53-9-W5M	Ptn. of SE 36-53-13-W5M	of SE 27-53-15-W5M	of NE 24-53-17-W5M
NE 21-53-9-W5M	Ptn. of SE 36-53-13-W5M	SW 27-53-15-W5M	Plan 3731MC of NW 24-53-17-W5M
NW 21-53-9-W5M	Plan 5842KS, Lot A of SE 36-53-13-W5M	Plan 0827325, Block 4, Lot 1	Plan 691AC of NW 24-53-17-W5M
Ptn. of NE 20-53-9-W5M	Plan 3729NY, Lot (B) of SE 36-53-13-W5M	of SE 28-53-15-W5M	Ptn. of NW 24-53-17-W5M
NE 20-53-9-W5M	Ptn. of SE 36-53-13-W5M	SE 28-53-15-W5M	Ptn. of NE 23-53-17-W5M
NW 20-53-9-W5M	SW 36-53-13-W5M	S 1/2 of SW 28-53-15-W5M Plan 7921360, Block 3, Lot 26	Plan 5453NY, Lot (D) of NW 23-53-17-W5M
NE 19-53-9-W5M NW 19-53-9-W5M	Plan 0728743, Block 2, Lot 1	of \$ 29-53-15-W5M	Plan 5453NY, Lot (C) of NW 23-53-17-W5M
NW 19-53-9-W5M NE 24-53-10-W5M	of SE 35-53-13-W5M	Plan 7921360, Block 3, Lot 24	Plan 5453NY, Lot (B) of NW 23-53-17-W5M
NW 24-53-10-W5M	SE 35-53-13-W5M	of S 29-53-15-W5M	Plan 5453NY, Lot (A) of NW 23-53-17-W5M
NW 24-53-10-W5M NE 23-53-10-W5M	SW 35-53-13-W5M	Plan 7921360, Block 3, Lot 23	Ptn. of NE 22-53-17-W5M
NW 23-53-10-W5M	SE 34-53-13-W5M	of S 29-53-15-W5M	Ptn. of NE 22-53-17-W5M
NE 22-53-10-W5M	Plan 2981KS, Block (C) of SW 34-53-13-W5M	Plan 7921360, Block 2, Lot 1 of S 29-53-15-W5M	Plan 8371AA, Block (X) of NW 22-53-17-W5
NW 22-53-10-W5M	Plan 2981KS, Block (A) of SW 34-53-13-W5M	Plan 7921360, Block 2, Lot 6	Plan 9622722, Block A, Lot 1 of NE 21-53-17-W5M
NE 21-53-10-W5M	Plan 0520062, Block 1, Lot 1 of SE 33-53-13-W5M	of S 29-53-15-W5M	Plan 2071AC, Block (A) of NE 21-53-17-W5N
21.00.10.1000	er was we like High		From 207 (Art., \$100K (A) Of ARE 21-53-17-W5F

Page 22 Community Voice August 6, 2019

#### **PUBLIC NOTICE**

Plan 7720071, Block Nineteen (19), Lot Ninety SE 3-53-19-W5M SW 36-52-23-W5M SW 18-51-24-W5M Three-R (93-R) of E 21-53-17-W5M SW 3-53-19-W5M NF 35-52-23-W5M SE 13-51-25-W5M N 1/2 of NW 21-53-17-W5M SE 4-53-19-W5M SE 35-52-23-W5M NE 12-51-25-W5M Plan 489KS, Block X of NW 21-53-17-W5M Plan 9521544, Lot 1 of SW 4-53-19-W5M SW 35-52-23-W5M NW 12-51-25-W5M Plan 9320119, Block 1, Lot 7 SE 5-53-19-W5M NW 26-52-23-W5M NE 11-51-25-W5M of NE 20-53-17-W5M S 1/2 of SW 5-53-19-W5M NE 27-52-23-W5M SE 11-51-25-W5M Plan 1320169, Block 2, Lot 12 SE 6-53-19-W5M SE 27-52-23-W5M SW 11-51-25-W5M of NE 20-53-17-W5M Ptn. of SW 6-53-19-W5M SW 27-52-23-W5M NW 2-51-25-W5M Plan 3719ET, Block Two (2), Ptn. Lot Three (3) of NE 20-53-17-W5M Railway Plan 54RS of SW 6-53-19-W5M NE 3-51-25-W5M SE 28-52-23-W5M NW 20-53-17-W5M Ptn. of SW 6-53-19-W5M NE 21-52-23-W5M NW 3-51-25-W5M NE 19-53-17-W5M SE 1-53-20-W5M NW 21-52-23-W5M SW 3-51-25-W5M SE 19-53-17-W5M SW 1-53-20-W5M SW 21-52-23-W5M SE 4-51-25-W5M Plan 0021462, Block 2, Lot 1 SE 2-53-20-W5M SE 20-52-23-W5M SW 4-51-25-W5M of SW 19-53-17-W5M NE 35-52-20-W5M NE 20-52-23-W5M NW 32-50-25-W5M Plan 0021458, Lot 12ER NW 35-52-20-W5M SW 20-52-23-W5M NE 31-50-25-W5M of SW 19-53-17-W5M NE 34-52-20-W5M NW 17-52-23-W5M Descriptive Plan 9926009, Lot 2 Bench Creek of SW 19-53-17-W5M of N 31-50-25-W5M SE 3-53-20-W5M NE 18-52-23-W5M Condominium Plan 0021458 Maskuta Creek of NW 31-50-25-W5M SW 3-53-20-W5M SE 18-52-23-W5M of SW 19-53-17-W5M Plan 6571KS. Lot A of NW 31-50-25-W5M SE 4-53-20-W5M SW 18-52-23-W5M Condo Plan 0021458, Unit 8 Plan 8421589, Lot 1A of SW 31-50-25-W5M of SW 19-53-17-W5M SW 4-53-20-W5M SE 13-52-24-W5M Plan 9222890, Lot 5 of S 31-50-25-W5M Condo Plan 0021458. Unit 9 SE 5-53-20-W5M Railway Plan 7468T of SE 13-52-24-W5M of SW 19-53-17-W5M Plan 9221268, Lot 12 of SW 31-50-25-W5M SW 5-53-20-W5M Plan 5251TR, Block 1, Lot 4 of NW 12 & Condo Plan 0021458, Unit 10 SW 13-52-24-W5M Plan 9221268, Lot 2 of SW 31-50-25-W5M SE 6-53-20-W5M of SW 19-53-17-W5M Desc. Plan 9525366, Block 1, Lot 8 Plan 9221268, Lot 3 of SW 31-50-25-W5M SW 6-53-20-W5M Plan 0021462, Block 1, Lot 1 of NW 12-52-24-W5M Plan 9221268. Lot 4 of SW 31-50-25-W5M SE 1-53-21-W5M of SW 19-53-17-W5M Plan 5251TR, Block One (1), Lot Three (3) Plan 9221268, Lot 5 of SW 31-50-25-W5M Plan 0323500, Block 1, Lot 3 SW 1-53-21-W5M of NW 12-52-24-W5M Descriptive Plan 9921661, Lot 1 of SE 24-53-18-W5M SE 2-53-21-W5M Plan 5251TR, Block One (1), Lot Two-R (2-R) of NE 25-50-26-W5M SE 24-53-18-W5M SW 2-53-21-W5M (Reserve) of NW 12-52-24-W5M Ptn. of NE 25-50-26-W5M N 1/2 of NE 13-53-18-W5M Plan 8721549, Block 1, Lot 6 SE 3-53-21-W5M Ptn. of SE 36-50-26-W5M of NW 12-52-24-W5M NW 13-53-18-W5M SW 3-53-21-W5M NW 25-50-26-W5M Desc. Plan 9520629, Lot 7 NE 14-53-18-W5M SE 4-53-21-W5M of NW 12-52-24-W5M SW 25-50-26-W5M NW 14-53-18-W5M NE 33-52-21-W5M Plan 5251TR, Block One (1), Lot Five-R (5-R) NE 23-50-26-W5M NE 15-53-18-W5M NW 33-52-21-W5M (Reserve) of NW 12-52-24-W5M SE 23-50-26-W5M NW 15-53-18-W5M NE 32-52-21-W5M NE 11-52-24-W5M SW 23-50-26-W5M NE 16-53-18-W5M NW 32-52-21-W5M NW 11-52-24-W5M Plan 052 0771, Block 1, Lot 3 NW 16-53-18-W5M NE 31-52-21-W5M SW 11-52-24-W5M of NW 14-50-26-W5M NE 17-53-18-W5M Railway Plan 3998X of NE 31-52-21-W5M SF 10-52-24-W5M Plan 052 0771, Block 1 & 2, Lot 2 SE 17-53-18-W5M SE 31-52-21-W5M of NW 14-50-26-W5M NE 3-52-24-W5M SW 17-53-18-W5M Plan 052 0771, Block 2, Lot 3, Ptn. NW 14, SW 31-52-21-W5M NW 3-52-24-W5M Ptn. SW 14 & Ptn. SE 15 50-26-W5M SE 18-53-18-W5M SE 36-52-22-W5M Plan 2289BS of NW 3-52-24-W5M W 14-50-26-W5M Filed Plan 3781HW, Pump Site SW 38-52-22-W5M NE 4-52-24-W5M of SW 18-53-18-W5M Plan 052 0771, Block 2, Lot 2 NW 36-52-22-W5M SE 4-52-24-W5M of SE 15-50-26-W5M Plan 168NY of SW 18-53-18-W5M NE 35-52-22-W5M SW 4-52-24-W5M NE 10-50-26-W5M Plan 9624243, Block 2, Lot 1 NW 35-52-22-W5M NW 33-51-24-W5M of SW 18-53-18-W5M NW 10-50-26-W5M SW 2-53-22-W5M Plan 3286BU of NW 33-51-24-W5M Ptn. of SE 13-53-19-W5M SE 10-50-26-W5M SE 3-53-22-W5M SW 33-51-24-W5M Plan 7620526, Lot (R) (Reserve) SW 10-50-26-W5M of SE 13-53-19-W5M SW 3-53-22-W5M Railway Plan 7415AH of SW 33-51-24-W5M NW 3-50-26-W5M SE 4-53-22-W5M Plan 7620526. Lot A of SE 13-53-19-W5M Railway Plan 1423575, Area 'A' NE 4-50-26-W5M of \$ 33-51-24-W5M Ptn, of SE 13-53-19-W5M NE 4-53-22-W5M SE 4-50-26-W5M NW 28-51-24-W5M Plan 8320018, Lot B of SE 13-53-19-W5M NW 4-53-22-W5M NE 33-49-26-W5M SW 28-51-24-W5M SW 13-53-19-W5M SW 4-53-22-W5M NW 33-49-26-W5M NW 21-51-24-W5M SE 5-53-22-W5M NW 12-53-19-W5M Plan 4465RS, Pump Station Site, N 1/2 Ptn. NE 20-51-24-W5M SW 5-53-22-W5M NE 11-53-19-W5M of NW 33-49-26-W5M NW 20-51-24-W5M SE 11-53-19-W5M SE 6-53-22-W5M SW 11-53-19-W5M SW 6-53-22-W5M SW 20-51-24-W5M SE 19-51-24-W5M NW 2-53-19-W5M NW 31-52-22-W5M NE 18-51-24-W5M NE 36-52-23-W5M SW 2-53-19-W5M NW 18-51-24-W5M Plan 54RS of SE 3-53-19-W5M NW 36-52-23-W5M

August 6, 2019 Community Voice Page 23

# CONTRACT AWARDED FOR THE REDEVELOPMENT OF WHISTLERS CAMPGROUND IN JASPER NATIONAL PARK

Submitted by Jim Eglinski, MP – Yellowhead

Jim Eglinski, Member of Parliament for Yellowhead, is pleased to advise constituents, that Parks Canada has finally announced that a \$48.7 million construction contract has been awarded to PCL Limited,

based in Edmonton, Alberta, for the redevelopment of Whistlers Campground in Jasper National Park. Parks Canada will work with PCL to finalize the construction schedule and will share updates as more information becomes available.

When the campground reopens, visitors will be greeted with a new

registration centre, 17 new combined washroom and shower facilities throughout the campground, improved campsites, and wider roads for two-way traffic. Underground services will be replaced to improve water, sewer and electrical systems, as well as upgrade many of the existing electrical campsites to

50 Amp service.

"This is great news for many businesses in Jasper that have contacted me worried about whether their business would survive due to Whistlers Campground being closed. Hopefully, this will bring a sigh of relief for many business owners," concluded MP Eglinski.

# DEADLINE EXTENDED FOR FARM AND SCHOOL DRIVERS

Submitted by Government of Alberta

Alberta is extending the deadline for farmers and school bus drivers to meet training requirements as new commercial drivers. Farmers and farm workers can apply for an extension to meet the training and testing requirements for a Class 1 driver's licence before March 1, 2021. New school bus drivers will have until July 31, 2020 to meet the requirements for a Class 2 driver's

licence.

"The school bus driver and farming industries are highly flexible, seasonal industries that indicated they need more time to adjust to the MELT requirements. Our government is committed to taking steps to work with farmers and school bus drivers to ensure we have a robust driver training system in place that works for industry, without compromising safety. This extension ensures these key industries can continue their work without disruption, particularly during the

busy back-to-school and harvest seasons." - Ric McIver, Minister of Transportation

Quick facts

- Alberta introduced Mandatory Entry-Level Training (MELT) requirements for drivers seeking Class 1 and Class 2 commercial licences on March 1, 2019.
- Eligible farmers and farm workers can apply to Alberta Transportation for the MELT deadline extension until Nov. 30, 2020, while eligible school bus drivers can apply until July 31, 2020.
- Farmers and farm workers must pass the Class 1 enhanced knowledge and road tests that are based on the MELT curriculum before March 1, 2021 to keep their commercial licence.
- School bus drivers must pass the Class 2 MELT enhanced tests by July 31, 2020.
- School bus drivers who do not have an S Endorsement on their driver's licence will have until July 31, 2020 to complete the School Bus Driver Improvement Program.

